

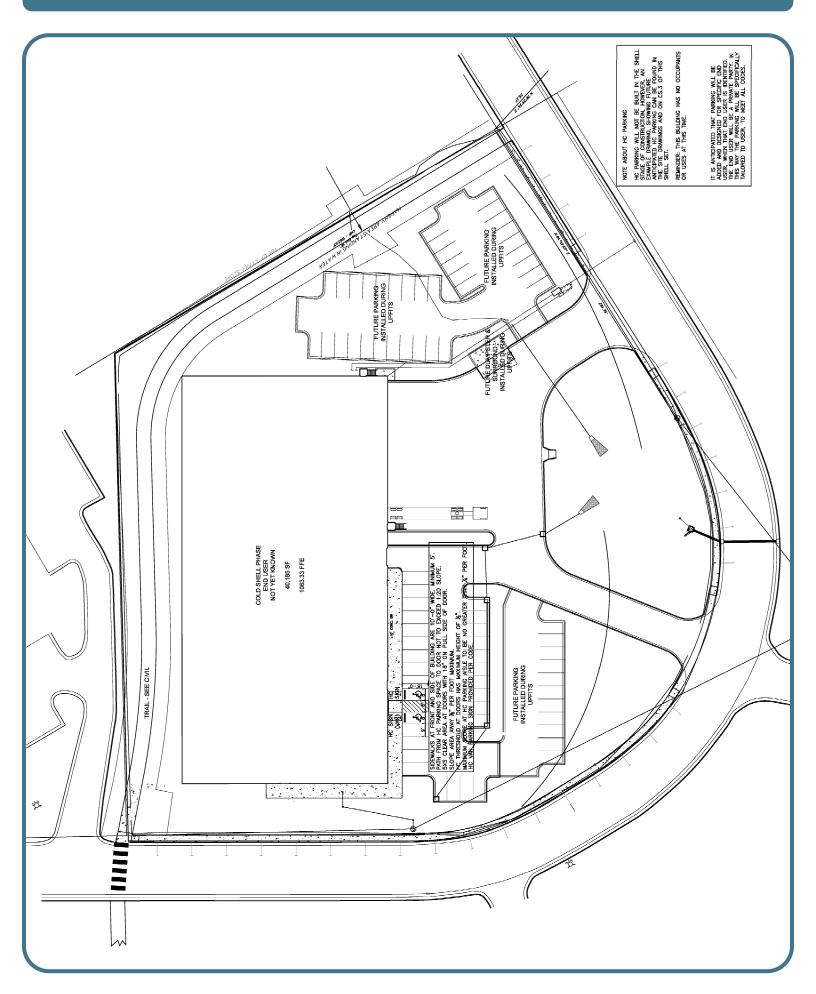
LAKE PARK SPEC BUILDING 40,185 sf with 26' ceilings—\$2,695,000

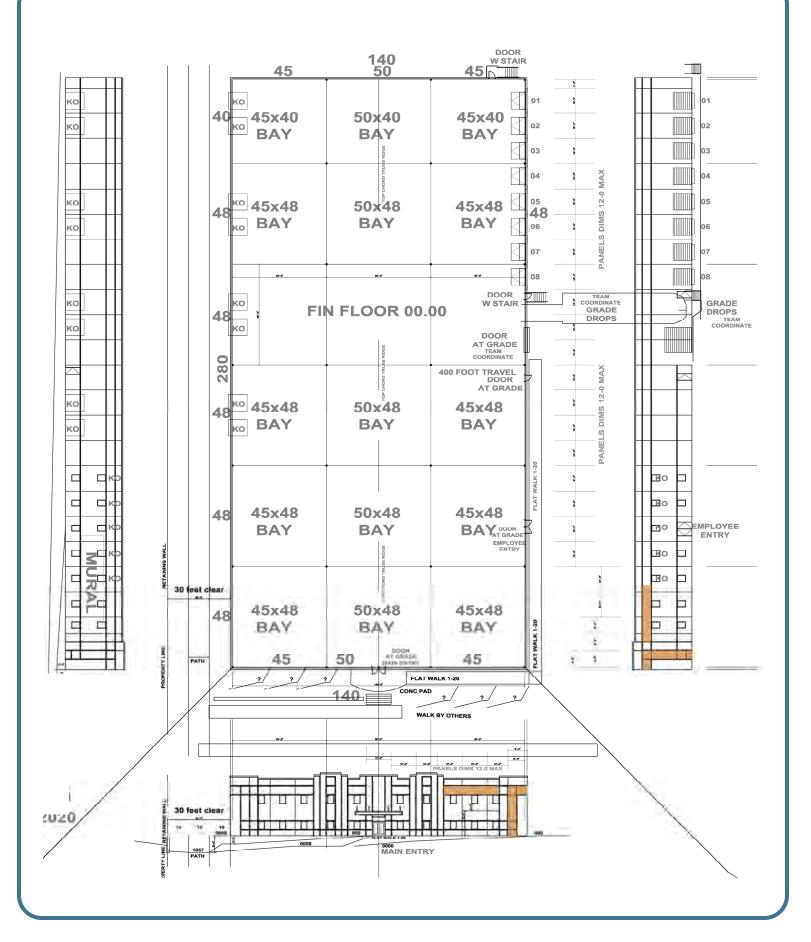


- 40,185 sf with 26' ceilings
- Ideal space for Light Industrial, Flex, Office, Brewery, Distillery
- Fronts on Hickory's Aviation Walk greenway
- Annual Average Daily Traffic of 45,000 on US321
- Concrete Pre-cast panel walls
- Floor slab not installed, perfect for food manufacturing, heavy production requiring pits, specialized reinforcement, or insulation for freezer
- 45' x 48' column spacing
- Two 8' x 9' dock doors and 6 knockout panels for additional dock doors
- One 12' x 14' drive-in door
- Site plan includes 64 parking spaces
- Situated on 3.5 acres
- Duke Energy 3-phase underground 12kV lines adjacent to site; 1.5 miles to substation
- *City of Hickory* **12**" water line *and* **8**" wastewater line *adjacent to site*
- Piedmont Natural Gas 2" gas line adjacent to site
- Located in an established business park

- **300 yards from US321**, *a four-lane interstate quality highway*
- 3 miles to I-40; 36 miles to I-85; 33 miles to I-77
- **1 hour** to Charlotte Douglas International Airport
- Fast track permitting with maximum permitting time of 10 days
- Low tax rate—total rate of \$1.1625/\$100 valuation
- *Population of over 807,000 within a 45-minute drive time including a* **labor force of over 391,000**
- 28% of the Metro Area workforce employed in manufacturing compared to the NC average of 11% and the US average of 9%
- Over 425 manufacturers in Catawba County alone
- *Metro Area ranked* **#1 in the US for Cost of Doing Business** by Forbes.com (no lower than 6th since 2006)
- *Metro Area has* **\$2.49B in retail sales**—14th out of 100 NC counties
- Within one-day drive of 60% of the US population
- **1 Hour to Charlotte**, Greensboro/Winston-Salem, Piedmont Triad Airport, Asheville

Site Plan





Neighboring Businesses and Hickory Trail Features



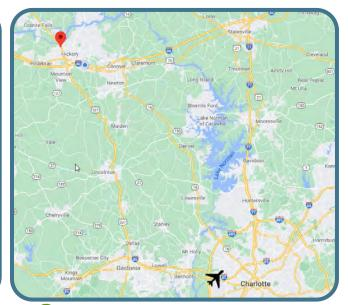
Spanning 10 miles across the city, the **Hickory Trail** will provide bicycle and pedestrian safety while connecting popular destinations and amenities. The **Hickory Trail** encompasses the **Riverwalk**, City Walk, **Aviation Walk**, Book Walk, and Old Lenoir Walk.

The Aviation Walk will include a pedestrian bridge (pictured right) over U.S. 321 and an approximately 1.7-mile bicycle and pedestrian trail that will travel by L.P. Frans Stadium, home of the Hickory Crawdads baseball team, continuing up to the Hickory Regional Airport.

The Riverwalk will offer on-land connections to existing and future amenities, including the Lake Hickory Trails, the Deidra Lackey Memorial Park, and the future pedestrian bridge across Lake Hickory. The Riverwalk will include a half mile of 10-foot-wide multiuse trails along Lake Hickory with elevated concrete decking supported on columns, metal handrails, landscaping, and other amenities.

- 3 miles to I-40 (E/W)
- 36 miles to I-85 (N/S)
- 1 hour to Charlotte-Douglas International Airport
- 1 hour to Norfolk Southern Intermodal Rail Facility
- 4 hours to the Port of Charleston, SC
- 4 hours, 15 minutes to the Port of Wilmington, NC
- Less than one-day drive time to 60% of the US population:
 - 1.5 hours to Spartanburg, SC
 - 3.5 hours to Charleston, SC 9.5 hours
 - 3.5 hours to Atlanta, GA
 - 5 hours to Chattanooga, TN
 - 6 hours to Washington, DC
- 6.5 hours to Cincinnati, OH
- 9.5 hours to Detroit, MI
- 9.5 hours to New York, NY
- 11 hours to Chicago, IL
- 12 hours to Miami, FL





Catawba EDC • 1960-B 13th Avenue Drive, SE • 828-267-1564 • edc@catawbacountync.gov • catawbaedc.org