



Town of Cary Pedestrian & Bicycle Infrastructure Updates

5th Annual Triangle Pedestrian & Bicycle Workshop February 27, 2015

Overview

Greenways

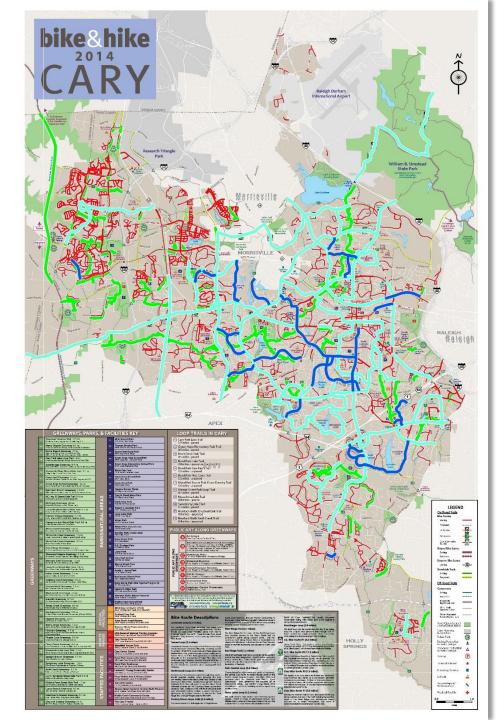
- 72+ miles
- Over 1 million users annually

Sidewalks

• 400+ miles

Bike Facilities

- 25 miles of roadway with striped lanes and sharrows
- 85 miles of signed routes
- Wide outside lanes standard on thoroughfares



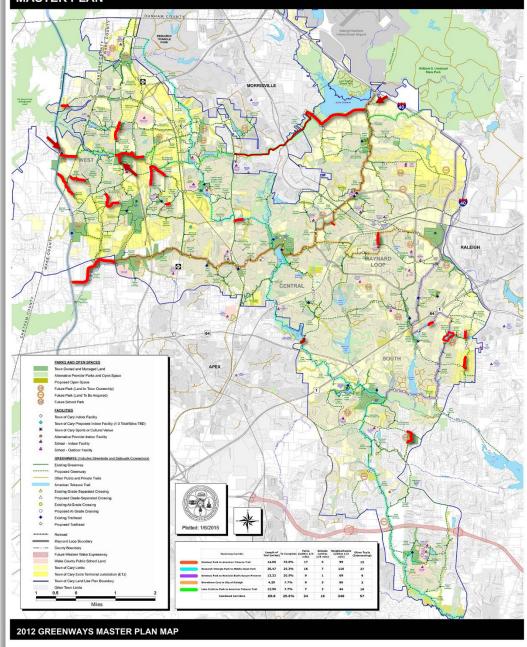
Greenways

Current projects to add 15+ miles

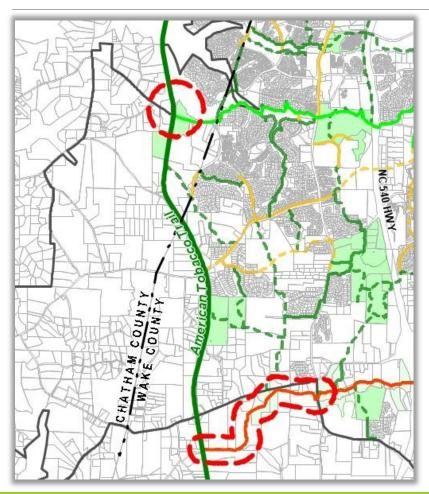
\$4,400,000 in bond funded improvements

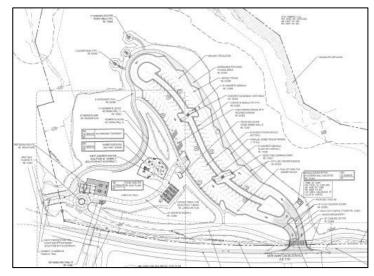
- Macedonia Lake
 Greenway
- White Oak Creek
 Greenway
- Panther Creek
 Greenway
- Crabtree Creek
 Greenway
- Trailheads: New Hope Church & Old Reedy Creek
- Others

TOWN OF CARY, NORTH CAROLINA PARKS, RECREATION & CULTURAL RESOURCES MASTER PLAN



New Hope Church Trailhead & White Oak Creek Greenway





Trailhead Completion: Summer 2015

Greenway Completion: 2017

Old Reedy Creek Rd Trailhead & Crabtree Creek Greenway

Trailhead Completion: Summer 2016

Greenway Completion: Summer 2017

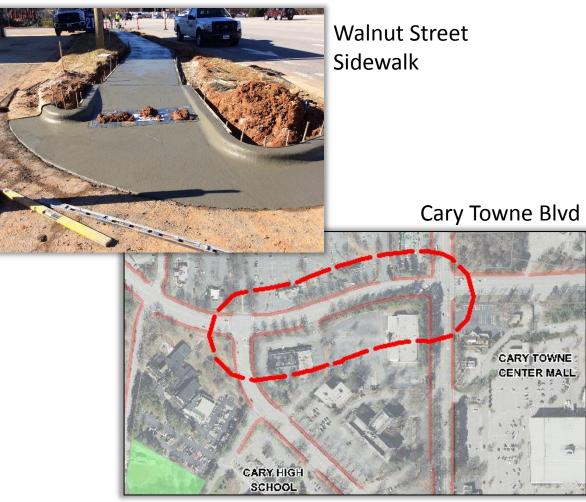


Sidewalks

18 projects in various stages of design and construction

\$7,780,000 in bond funded improvements

- Streetscape
 Improvements &
 Sidewalk Upgrades in
 Downtown
- Walnut Street Bridge
- W Chapel Hill Road
- Cary Towne Blvd
- Old Apex Road
- Others



Academy Street



Bike Facilities

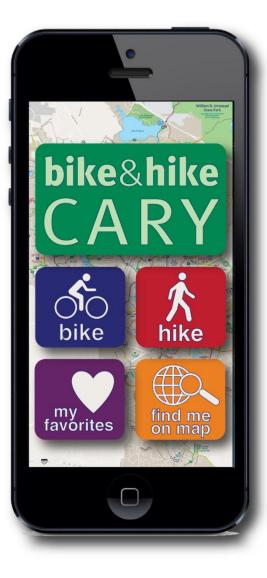
\$1,000,000 in bond funded improvements

- 28 additional miles of bike lanes and sharrows
- Improved detection at signals
- Bike lockers at Cary Depot
- EcoCounters
- Bike & Hike Mobile App









A MOBILE INTERACTIVE TOOL

allows users to search and select bicycle and hiking routes and recreation opportunities in Cary