



Town of Cary Pedestrian & Bicycle Infrastructure Updates

Triangle Pedestrian & Bicycle Workshop March 16, 2018

Overview

Greenways

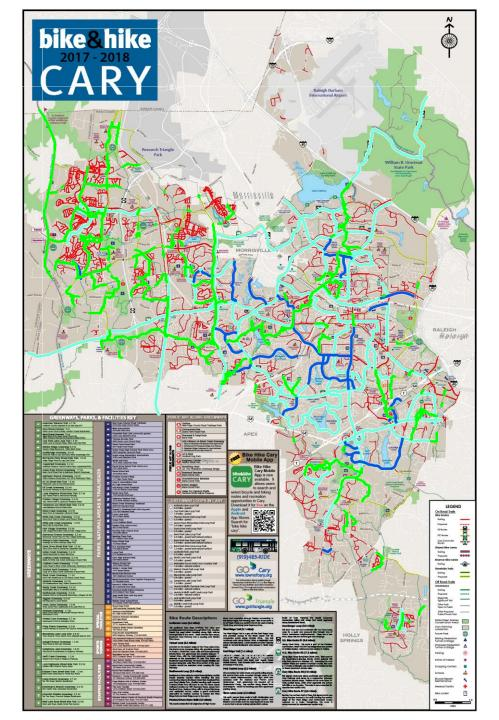
- 80 miles
- Over 1 million users annually

Sidewalks

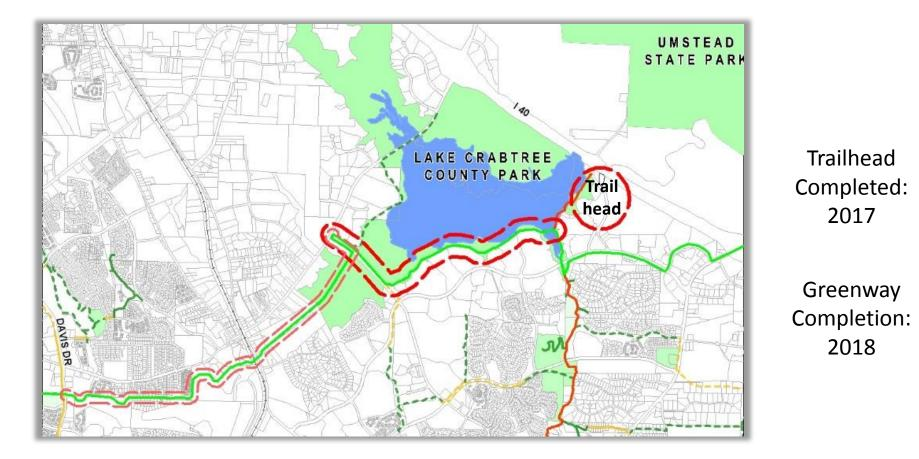
408 miles

Bike Facilities

- 43+ miles of roadway with striped lanes and sharrows
- 84 miles of signed routes
- Wide outside lanes standard on thoroughfares



Old Reedy Creek Rd Trailhead & Crabtree Creek Greenway





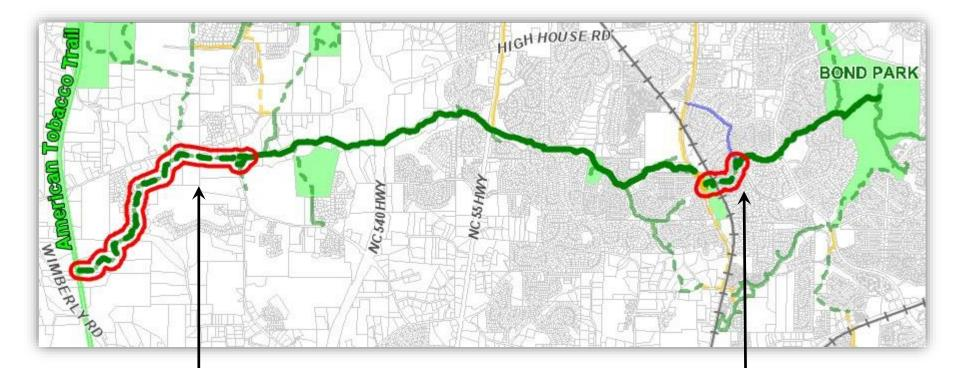
Old Reedy Creek Road Trailhead at Black Creek Greenway



Crabtree Creek Greenway

Completion 2018

White Oak Creek Greenway 7.3 Miles – Bond Park to the ATT



ATT Connection – 1.8 Miles Completion: 2018 MacArthur Section – .4 Miles Completion: 2019

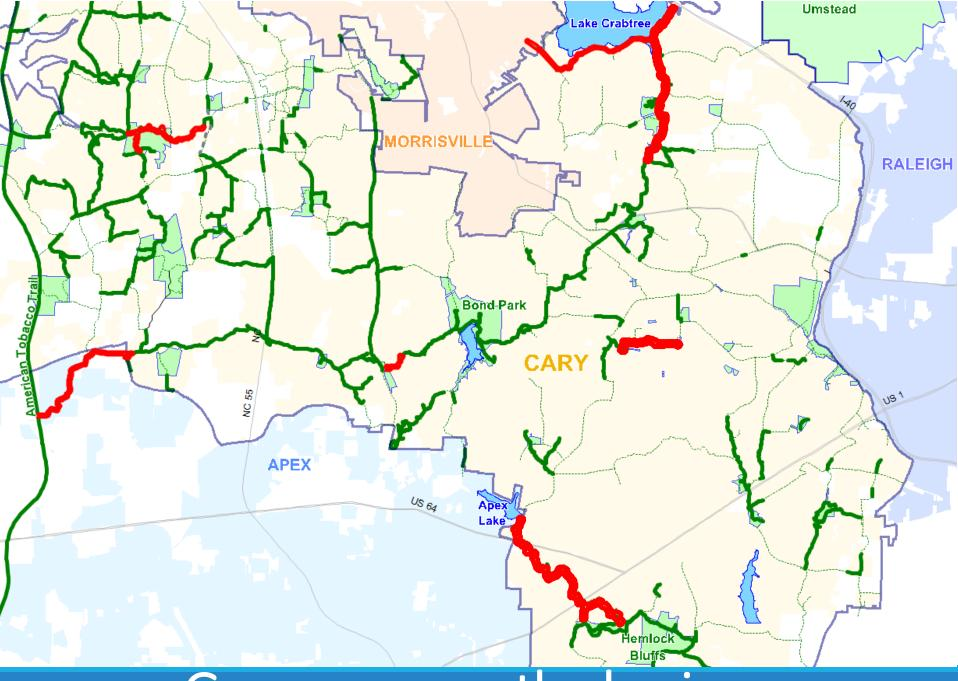


White Oak Creek Greenway

Completion 2018

Panther Creek Greenway 1.5 Miles – Cary Park Lake to Highcroft Drive





Greenways on the horizon

Bike Month & National Trails Day





- Bike Repair Class & Repair Station Installations
- Cycle Savvy Classes
- Bike to Work Day Ride
- Bike Ride on ECG to Fest in the West at Brooks Park
- Hike on Sears Farm Park Greenway
- 12-Mile West Cary Bike Ride from Brooks Park