TYPE OF WORK / ESTIMATED COST IN ACTUAL AMOUNT / PROJECT BREAKS

DOUTE/OITY					TOTAL	PRIOR								DELIV	ERABLE	PRO	GRAN	1								DEV	ELOPMENT	AL PRC)G
ROUTE/CITY COUNTY	ID NUMBER	. 10	CATION / DESCRIPTION	LENGTH (Miles)	PROJ	YEARS	; L	F	Y 2024		FY 20	5			2026			Y 2027		FY	2028		FY	2029			FY 2030		_
URBAN PROJE			CATION / DECOMINION	(miles)	COST	COST	101120		1 2024		1120				2020			LVLI			2020			LULU			112000		
VARIOUS	HL-0008		CTION IMPROVEMENTS AT		53,275,000		BA																						T
FRANKLIN			E LOCATIONS WITHIN THE AREA METROPOLITAN				BA BA	\vdash			C 5	000 C		_	520,000	_	+			-			_		_			⊢┼	╉
GRANVILLE		PLANNING	G ORGANIZATION (CAMPO)				BA	R	630,000	D		-		4	520,000	-	+			-					_			\vdash	╉
HARNETT		BOUNDAF	RY.				BA		,	-	U 170	000 D																	T
JOHNSTON WAKE							BA				-	000 D		C 2,	961,000 [)	С	405,000	D									\square	4
WARE							BGBA BGBA	\vdash			R 510	000 F 000 F	_	_		_	+			-			_		_			┢╼╋╋	╉
							BGBA				C 2,000			-			+			+					_			-+	+
							BGBA																						Ť
							BA	U	240,000	G																		\square	Ţ
							BGBA BA				C 1,685	000 G	i (C	315,000	3	_			-			_		_			⊢┼	+
							BA					-					+			-					_			\vdash	╉
							BA				C 18	000 H		C 1,	732,000 H	-													Ť
							BA	R	954,000	I	R 1,526	_		R	310,000 l		R	310,000	I										Ţ
							BA				U 350	_	-	<u> </u>	205 000 1	_	_	2 822 000	_	_			_		_			⊢┼╴	+
							BA BGBA	R	1,000,000	J	93	000		<u>v 3</u>	385,000		4	3,822,000		-			-			H		<u> </u>	╉
								PE	10,000																			-+	+
							BGBA					000 J																	1
							BGBA				C 14,300	000 J		_		_	_			_			_		_			⊢┼╴	+
							BA BA				U 225	000 1					+			-					_			\vdash	+
							BA				C 1,314	_		C 1,	686,000 l													-+	+
							BA																						1
							BA	\square			-	000 0	_		074 000	_	_			_								⊢┼	4
							BA BA				C 1,026	000 O	, ,	C	274,000	5	-			-			_		_			\vdash	╉
							BA				U 240	000 P					+											-+	+
							BA				-	000 P		C 1,	601,000	>													1
							HSIP				C 122	000 P		С	278,000	,												\square	1
							BA BA	\vdash			11 60	000 Q		-			-			-			_		_			⊢┼╴	+
							BA	R	360,000	Q	0 00		-	-	-		+			-					_	\vdash			+
							BA				C 1,315	000 Q	2	C 1,	719,000	2													T
					27,697,000		(BA)				R 1,526	000 I		R	310,000 I		R	310,000										\square	Т
EX							(BGBA)				R 1,500																	\square	Ţ
							(BA) (BGBA)	\vdash			U 350 U 100	_	_	_		_	+			-			_		_			┢╼╋╋	╉
							(BGBA) (BA)				0 100	000 5		с	93.000		с	5.385.000		C 3.	822.000				_			-+	╉
							(BGBA)							C 3,	838,000	J	_	6,521,000	J	/	942,000	J							t
	I Amendmen Agenda Co		See project break desciptio		S RELOCATION, DELAY		EX C EX D			•	IMBER DRI' UNSET LAI														ROGR	RESS			
	-		CONSTRUCTION FROM FY	Y 25 TO FY 26.			EX F EX G			-	LD STAGE	-			-		-						15 . PI	CHT.OF.W		PPOG	DESS		
	Initiated By	:	NCDOT				EX H		SR	1375 (S	IMPKINS R	DAD) /	NON-S	SYSTEM	(SIMPKIN	IS FAR	M LAN	IE) INTERS	ECTION	. INTERS	SECTION	N IMPRO	VEMEN	ITS RIGI	HT-OF-	-WAY	N PROGRESS		
		t Description:	See project break desciption				EX I EX J			•	LD STAGE				•												RESS	ON RO4	יס
	Agenda Co	mment:	DELAY RIGHT-OF-WAY FR FROM FY 25 TO FY 26.	ROM FY 24 TO FY 2	5, DELAY CONSTRUCTION	N	EX L		RC		BUFFALO	ROAI	D.														IN PROGRESS		
	Initiated By	:	NCDOT				EX O				OHNSON R		-																
	········						EX P			-	RSECTION	-																	
							EX Q				ELLS LAKE										RIGHT-	OF-WAY	IN PRO	OGRESS					
							EX S		SR	1382 (0	LDE SOUT	I ROAI	D) INTE	ERSECT	ion in Ra	ALIEGH	. INTE	RSECTION	IMPRO	VEMENT	'S DE	LETED.							
							EX I				LD STAGE																		
ITEM N AGENDA D	OATE: 2/6/2025						EX J				50 (BENSO ROAD.	I ROAI	D) AT S	SR 2728	(RAND R	OAD) A	ND SR	R 2711 (BUI	FFALOE	ROAD).	INTERS	ECTION	I IMPRO	VEMENTS	, INCL	UDING	WIDENING OF	BENSO)N

DIV - Division Category EX - Exempt Category HF - State Dollars (Non STI) REG - Regional Category Statewide Category TRN - Transition Project EX - Exempt Category SD - State Dollars (Non STI)

COST AND SCHEDULES ARE PRELIMINARY AND SUBJECT TO SIGNIFICANT CHANGE AS MORE INFORMATION BECOMES AVAILABLE

GRAM						UNFUNDE	D
FY 2031		FY 2032		FY 2033	F	UTURE YEA	RS
					_		
							_
					⊢		+
							_
							-
							_
							_
							_
├							-
							_
 							
↓							_
 							-
							_
							-
├							_
							<u> </u>
╞───┼					⊢	+	-
							+
	-+						_
							1

AD BETWEEN RAND

ON ROAD BETWEEN RAND ROAD AND

TYPE OF WORK / ESTIMATED COST IN ACTUAL AMOUNT / PROJECT BREAKS

					τοται	PRIOR									VERABLI			M		_						VELOPMENTA		CP
ROUTE/CITY		ID		LENGTH	TOTAL PROJ	YEARS	L									e PKL									DE			GRI
COUNTY		IUMBER	LOCATION / DESCRIPTION	(Miles)	COST	COST	FUNDS	F١	Y 2024		F	Y 2025		F١	Y 2026			FY 2027		FY 202	8		FY 2029			FY 2030		F
URBAN PROJE VARIOUS		L-0008 INTERS	SECTION IMPROVEMENTS AT		53,275,000		BA			- 1	<u> </u>		- 1	—						1		Т		_		<u>г г</u>	—	Т
FRANKLIN	п	MULTI	PLE LOCATIONS WITHIN THE		JJ,27J,000		BA	\vdash			с	5,000		+		\vdash	+		+			╉╋		\neg	\vdash	├	+	┢
GRANVILLE							BA						(С	520,000	C												
HARNETT		PLANN BOUND	ING ORGANIZATION (CAMPO)				BA	R	630,000 [_			_					+			+						╇
JOHNSTON							BA BA				U C	170,000 C 34.000 C	_	c :	2,961,000	n	С	405.0		-		╉╋		-		├	-	╋
WAKE							BGBA			_	R	510,000 F	Í	Ť	2,301,000		Ť	400,0										t
							BGBA			1	U	50,000 F	-															
							BGBA			- (C I	2,000,000 F	-	+					+		_	+		_		↓		+
							BGBA BA	U	240,000		-			+								+		_		<u> </u>	-	╈
							BGBA		,		С	1,685,000	G (с	315,000	G												+
							BA																					
							BA BA			-	с	18,000			1,732,000				+ $+$	-	_	+		_			_	╋
							BA BA	R	954,000 I	_	-	1,526,000		_	310,000		R	310,0	001			+		_		<u> </u>	-	╈
							BA			i	U	350,000 I			,			,.										
							BA			(С	93,000 I	(C t	5,385,000		С	3,822,0	00 1									
							BGBA BGBA	R PE	1,000,000 J 10,000 J		_		_	+			_		+ +	-	_	╉╋		_		├	_	+
							BGBA	FE	10,000	<u>'</u>	U	600,000		+					+			+		-			+	+
							BGBA			(C 1	4,300,000	_															T
							BA												+ $+$									
							BA BA					225,000 L 1,314,000 L	- (1,686,000	_			+			+		_		+	-	+-
							BA				۲	1,314,000			1,000,000	-						+				 		╋
							BA			I	U	125,000	2															T
							BA			- (C	1,026,000		С	274,000	0			+			+						╇
							BA BA			_		240,000 F	, -	-			-		+ $+$		-	+		_		<u> </u>	-	╋
							BA				c	699,000 F	. (C 1	1,601,000	Р						+				 		╋
							HSIP			(С	122,000 F) (278,000													1
							BA				_		-	-					+			+				$ \downarrow \downarrow$		+
							BA BA	R	360,000		<u> </u>	60,000	-	+			-		+ $+$	-		╉╋		-		├	-	╋
							BA		000,000	<u> </u>	с	1,315,000	2 (C 1	1,719,000	Q						+						┢
					6,034,000		(BA)				U	240,000 F)	T					11			ĪĪ			Ē		Ĩ	T
EX					0,004,000		(BA)			I	U	60,000	2															
							(BA)				_			C	699,000	P	C	1,601,0	00 P		_	+				↓ →		+
							(HSIP) (BA)				-			C 1	122,000 1.315.000	0	C	278,0 1,719,0				+		_	\vdash			╋
							(0A)								1,313,000	v	v	1,713,0								1 1		-
	A In Q A A	mendment Descriptic genda Comment: itiated By: mendment Descriptic genda Comment: itiated By:	 See project break desciption TO ALLOW ADDITIONAL TI CONSTRUCTION FROM FY NCDOT See project break desciption TO ALLOW ADDITIONAL TI CONSTRUCTION FROM FY NCDOT 	IME FOR PLANNING 25 TO FY 26. ons IME FOR PLANNING			EX C EX D EX F EX G EX H EX I EX J EX L EX Q EX Q EX Q EX S REG P		SR SR SR SR SR RO/ SR SR SR SR SR	1301 (SI 1006 (O 1393 (H 1375 (SI 1006 (O 50 (BEN AD AND 1386 (B 2735 (J0 50 INTE 1386 (B 1382 (O	UNSET DLD ST ULLTO UMPKII DLD ST NSON I D BUFF ELLS I OHNS(ERSEC ELLS I DLDE S	T LAKE RO AGE ROAD P-NEEDMO NS ROAD) / AGE ROAD ROAD) AT ALOE ROA LAKE ROA ON ROAD) I TION. INTE LAKE ROA	AD) INT D) AND S RE ROA NON-S NON-S NON-S NON-S SR 2728 AD. D) AND S SR 2728 AD. D) AND S SR 2728 AD. D) SR 2 INTERS RSECTI D) INTE AD) INTE	ERSEC SR 1010 AD) INT YSTEM SR 2730 (RANE 1386 (C ECTIO ION IMI RSECT ERSEC	CTION IN H 0 (TEN TEI TERSECTI M (SIMPKII 6 (ROCK S D ROAD) A GRAHAM N IN.INTERSI PROVEME TION IN AF TION IN R	HOLLY IN ROA ION IN NS FAI SERVIC AND SF NEWTC ECTIO ENTS PEX. IN ALIEGI	SPRI D) IN FUQU RM LA CE ST R 2711 DN RC N IMP RIGI ITERS H. INT	NGS. INT TERSECT JAY VARII ANE) INTE ATION RC I (BUFFAI DAD) INTE PROVEME HT-OF-W/ SECTION I TERSECTI	ERSECTIO ION IMPRO IA. INTER RESECTION IAD) INTER OE ROAD RESECTION NTS RIC AY IN PRO MPROVEN ON IMPRO	DVEMENTS. SECTION IMP N. INTERSEC RSECTION IM I). INTERSEC ON INTERSEC SHT-OF-WAY GRESS MENTS RIG IVEMENTS	ients Roveme Ton Imp Proven Fion Imp Tion Imp In Prog HT-of-W	RIGH ENTS. PROVE PROVE PROVE GRESS	IT-OF-WAY IN F - RIGHT-OF-W EMENTS RIGI S - RIGHT-OF-V EMENTS, INCLU EMENTS RIGI	iay in ht-of- vay in Jding	PROC -WAY I PRO WIDE	IN PROGRESS	N ROAI	D BE
ITEM N AGENDA	DATE: 3/6	/2025					EX Q		SR	1390 (O	PTIMIS	ST FARM R	OAD), S	SR 1386	6 (BELLS I	LAKE	ROAD) INTERS	ECTION IN	APEX. INTER	SECTIO	N IMP	ROVEMENTS.					

DIV - Division Category EX - Exempt Category SD - State Dollars (Non STI) HF - State Dollars (Non STI) REG - Regional Category SW - Statewide Category TRN - Transition Project

GRAM							UNFUNDED)
FY 2031		FY 2032		FY 2033		F	UTURE YEA	RS
	_						-	┢──
	_		 					┣──
	_							┢──
							1	
								-
	_						-	-
	_					_		
	_					-		
								+
	_						-	-
	_		 					<u> </u>
 			 _			\vdash		
								<u>+</u>
								+
1							1	1
					\square	⊢		┣──
								<u> </u>
								<u> </u>
├ ──┤						-		┣—
├───┤						⊢		┼──
I							1	<u> </u>

DAD BETWEEN RAND

TYPE OF WORK / ESTIMATED COST IN ACTUAL AMOUNT / PROJECT BREAKS

DOUTE/OFF			TOTAL	PRIOR			1	TPE OF	WORK / EST	IMATE		IST IN AC				JECIB	REAKS					DF	/ELOPMENTA		GR
ROUTE/CITY COUNTY	ID NUMBER	LOCATION / DESCRIPTION	LENGTH PROJ	YEARS	;		FY 2024		FY 2025			FY 2026	2770		FY 2027		FY 202	8		FY 2029		21	FY 2030		100
URBAN PROJECTS			(-											-							
VARIOUS	- HL-0008	INTERSECTION IMPROVEMENTS AT	53,275,000		BA																				L
FRANKLIN		MULTIPLE LOCATIONS WITHIN THE			BA	++			5,000	С	_			_							$ \rightarrow $		_	\rightarrow	╇
GRANVILLE		CAPITAL AREA METROPOLITAN PLANNING ORGANIZATION (CAMPO)			BA						С	520,000	С								+			\rightarrow	_
HARNETT		BOUNDARY.			BA	R	630,000		470.000				\vdash					_	++		4		┢─────╋		╇
JOHNSTON					BA BA	+			.,		С	2,961,000		с	405,000			_	+		+		┢━━━━━╋	\rightarrow	┿
WAKE					BGBA	++		F	. ,		4	2,901,000		4	405,000				++		+	\vdash	·+	+	╋
					BGBA	+			· · · · · ·	F			+					-			+	\vdash	ł	+	╈
					BGBA				,												+		 	+	╈
					BGBA																+		t		t
					BA	U	240,000	G																	T
					BGBA				1,685,000	G	С	315,000	G												T
					BA																				
					BA																				
					BA				.,		С	1,732,000					L		++		+		I		╇
					BA	R	954,000	IF	.,020,000		R	310,000	1	R	310,000						+			\rightarrow	+
					BA	++			350,000						0.000.000			_	++		4		┢─────╋		╇
					BA BGBA	R	1,000,000	. (93,000		C	5,385,000	-	С	3,822,000	-		_	++		+		·	\rightarrow	╋
					BGBA	PE	10,000			\vdash			+	-				_	++		+	\vdash	·+	\rightarrow	╋
					BGBA	11	10,000	ľι	600,000	1											+		ł	+	╈
					BGBA				<i>i</i>												+		 	+	╈
					BA																				t
					BA			1	225,000	L															T
					BA			(1,314,000	L	С	1,686,000	L												
					BA																				
					BA			l	.,															\rightarrow	_
					BA	++			1,026,000	0	С	274,000	0					_	++		+		┢─────╋	\rightarrow	╋
					BA BA	++		1	240.000		_		+	_				_	++		+		·	\rightarrow	╋
					BA	+			,		с	1,601,000		-				_	++		+	\vdash	·+	\rightarrow	╋
					HSIP	+ +			,		c	278,000									4	\vdash	+	-+	╋
					BA				122,000	<u> </u>	<u> </u>	210,000	r I								+		 	+	╈
					BA			1	60,000	Q											+		t		+
					BA	R	360,000	Q	í í													H			T
					BA			(1,315,000	Q	С	1,719,000	Q												
			4,236,000		(BA)	ТТ		F	700,000	D															Г
EX			4,200,000		(BA)			l	170,000	D												H			T
LA					(BA)						С	34,000	D	С	2,961,000	DC	405,	000 D							
D	Amendment I Agenda Com Initiated By:	Description: See project break descipti ment: TO REFLECT THE LATES1 FROM FY 25 TO FY 26. NCDOT	ons F DELIVERY SCHEDULE, DELAY CONST	RUCTION	EX C EX D EX F EX G EX H EX I EX J		SF SF SF SF SF	R 1301 (SI R 1006 (OI R 1393 (HI R 1375 (SI R 1006 (OI C 50 (BEN	D STAGE ROA	DAD) IN D) AND ORE RO / NON- D) AND SR 272	ITERSI) SR 10 (DAD) II (SYSTE) SR 27	ECTION IN 010 (TEN TE NTERSECT EM (SIMPKI 736 (ROCK)	HOLLY En Roa Ton In Ins Fa Servio	(SPRI AD) IN1 FUQU RM LA CE ST/	NGS. INTER Tersection Iay Varina. Ane) Inters Ation Road	SECTION N IMPRO INTERSI SECTION. D) INTERS	IMPROVEN /EMENTS. ECTION IMP INTERSECT	ients Rovem Tion Imp Proven	RIGHT ENTS PROVEN MENTS -	-of-way in Right-of- Ments Ri - Right-of	-way in Ight-of F-way in	i Progi F-Way I N Prog	IN PROGRESS		D BI
1					EX L		SF	R 1386 (BI	LLS LAKE RO									tion imp	PROVEN	MENTS R	GHT-OF	-WAY I	IN PROGRESS		

	J	FROM FY 25 TO FY 26.	EX	F
	1.10.4.10		EX	G
	Initiated By:	NCDOT	EX	н
			EX	I.
			EX	J
			EX	L
			EX	0
			EX	Ρ
			EX	Q
			EX	S
			EX	D
ENDA DATE:	1/8/2025			

AD BETWEEN RAND

SR 2735 (JOHNSON ROAD) INTERSECTION.INTERSECTION IMPROVEMENTS. - RIGHT-OF-WAY IN PROGRESS

NC 50 INTERSECTION. INTERSECTION IMPROVEMENTS. - RIGHT-OF-WAY IN PROGRESS

SR 1386 (BELLS LAKE ROAD) INTERSECTION IN APEX. INTERSECTION IMPROVEMENTS. - RIGHT-OF-WAY IN PROGRESS

SR 1382 (OLDE SOUTH ROAD) INTERSECTION IN RALIEGH. INTERSECTION IMPROVEMENTS. - DELETED.

SR 1152 (HOLLY SPRINGS ROAD), SR 1301 (SUNSET LAKE ROAD) INTERSECTION IN HOLLY SPRINGS. INTERSECTION IMPROVEMENTS.

ITEM N AGEN

EX - Exempt Category SD - State Dollars (Non STI) DIV - Division Category HF - State Dollars (Non STI) REG - Regional Category SW - Statewide Category TRN - Transition Project

GRAM							UNFUNDED)
FY 2031		FY 2032		FY 2033		I	FUTURE YEA	RS
					_	_		
	+							–
<u> </u>	+							—
			 _					┢
								<u> </u>
	\rightarrow							—
								–
								+
								<u> </u>
1								
	\rightarrow							
								1
	$ \rightarrow $							
 	+							
								+
								1
	$ \rightarrow $							
	+							
						L		
	$ \rightarrow $							┢
								L

TYPE OF WORK / ESTIMATED COST IN ACTUAL AMOUNT / PROJECT BREAKS

CUDKIY NUMBR LOCATION LOESCRIPTION Milling PC001 PV 202 PV 202	ROUTE/CITY	ID.			TOTAL	PRIOR					DELIVERABL	E PROG	RAM						DE	ELOPMENTA	L PRO	GF
	COUNTY	NUMBER	LOCATION / DESCRIPTION		PROJ COST	YEARS COST	FUNDS	FY 2024		FY 2025	FY 2026		FY 2027		FY 2028		FY 2029			FY 2030		_
HSIP C 183,000 Y C 1800 Z C 221,000 B C 221,000 B C 1800 Z <	HIGHWAY SAFET VARIOUS DURHAM FRANKLIN GRANVILLE PERSON VANCE WAKE	Y PROJECTS	SAFETY IMPROVEMENTS AT VARIOUS		PROJ COST	YEARS	HSIP HSIP	FY 2024	R R C C C C R R R R R R R R C C C C C C	2,000 AB 2,000 AC 77,000 AF 1,705,000 AG 50,000 O 2,000 Q 8,000 R 3,000 S 5,000 T 80,000 U 15,000 V 5,000 W 2,000 AA 3,000 AB 3,000 AC 5,000 AA 3,000 AC 5,000 Q 3,000 A 5,000 S 3,000 R 5,000 S 3,000 R 2,000 AA 114,000 AB 135,000 A 227,000 AA 1120,000 I 560,000 O 130,000 Q 125,000 R 440,000 S	DELIVERABLI FY 2026 I		RAM				FY 2029					
					485,000		HSIP HSIP (HSIP) (HSIP) (HSIP) (HSIP)	C 18,000 F	C C C R U	175,000 E 1,832,000 F 360,000 J 5,000 W 10,000 W	C 470,000	W										
HSIP C 18,000 F C 1,832,000 F C <thc< th=""> <thc< th=""> C</thc<></thc<>	w	Amendment [Description: See project break desciptio	ons			REG A	US 1	158 BUSII	NESS (WILLIAMSBC	DRO STREET) AT US	6 158 (OX	FORD LOOP R	oad) an	ND SR 1646 (SI	E INDUST	RY DRIVE). UPGR/	ADE T	RAFFI	C SIGNAL.		

SR 1370/SR 2684 (TRYON RO		DODADE TDAEEL	C CICNIAL INCTALL		CTDIAN ACCOMMODA	TIONS
3K 13/0/3K 2004 (1K10N KU	AD) INTERSECTION. U		C SIGNAL, INSTALL	UFURADE FEDE		ITIONS.

NORTH BEND DRIVE INTERSECTION. UPGRADE TRAFFIC SIGNAL, INSTALL/UPGRADE PEDESTRIAN ACCOMMODATIONS.

NEWTON ROAD INTERSECTION. UPGRADE TRAFFIC SIGNAL, INSTALL/UPGRADE PEDESTRIAN ACCOMMODATIONS.

NC 96 TO CHAPPELL LANE. INSTALL RUMBLE STRIPS.

NC 97 IN WAKE COUNTY TO VIRGINIA STATE LINE. INSTALL RUMBLE STRIPS.

NC 157 (GUESS ROAD) FROM DURHAM MUNICIPAL LIMITS TO ORANGE COUNTY LINE. INSTALL LONG LIFE PAVEMENT MARKINGS.

Page 4 of 14

COST AND SCHEDULES ARE PRELIMINARY AND SUBJECT TO SIGNIFICANT CHANGE AS MORE INFORMATION BECOMES AVAILABLE

W	Amendment Description:	See project break desciptions	REG	Α
	Agenda Comment:	TO REFLECT THE LATEST DELIVERY SCHEDULE, ACCELERATE UTILITIES	REG	AA
	-	FROM FY 26 TO FY 25.	DIV	AB
			DIV	AC
	Initiated By:	NCDOT	SW	AF
			REG	AG

EX - Exempt Category SD - State Dollars (Non STI)

HF - State Dollars (Non STI) REG - Regional Category SW - Statewide Category TRN - Transition Project

DIV - Division Category

EG AA IV AB ON AC

REG B

GRAM					L		UNFUNDED	
FY 2031		FY 2032		FY 2033		F١	JTURE YEA	RS
					 -			
					ŀ			┢
					ŀ			┢
					ŀ			┼──
		1			ŀ			─
					ŀ			+
					-			┢
			_		ŀ			–
					ŀ			
					ŀ			┢
		1			f			† – †
					ļ			
					ſ			
					ļ			
	\vdash				ŀ			\vdash
					H			
					ŀ			
					ŀ			┢
					F			\vdash
					Ē			
					ŀ			┢
					H			
		1			ŀ			
					ŀ			+
					F			\vdash
					Ē			
					ļ			
	\vdash				ļ			
	+ + -				╞			–
					ŀ	_		+
					ŀ	_		+
		1			f			\square
					ļ			
					ſ			
					ļ			\vdash
	\vdash				ļ			
	+ + -				ŀ			
	+ +				ŀ			┼──
					ŀ	_		+
					ŀ			\vdash
		1			ľ			\mathbf{T}
					ļ			
					Ī			
					ſ			

TYPE OF WORK / ESTIMATED COST IN ACTUAL AMOUNT / PROJECT BREAKS

ROUTE/CITY	ID		LENGTH	TOTAL	PRIOR			DELIVERABLE P	ROGRAM			DEVELOPMENTAL	PROGRAM			UNFUNDED
COUNTY	NUMBER	LOCATION / DESCRIPTION		PROJ COST	YEARS COST FUNDS	FY 2024	FY 2025	FY 2026	FY 2027	FY 2028	FY 2029	FY 2030	FY 2031	FY 2032	FY 2033	FUTURE YEARS
HIGHWAY SAFET	Y PROJECTS															
					REG C		IKLIN AND GRANVILLE VEMENT MARKINGS.	E COUNTY. NC 96 IN WAR	KE AND GRANVILLE COU	NTY. SR 1006 IN WAKE	COUNTY AND NC 50 IN	WAKE AND GRANVILLE COU	JNTY. INSTALL LONG			
					DIV D	SR 165	(TRINITY ROAD) AT S	R 3009 (EDWARDS MILL	ROAD). UPGRADE TRAF	FIC SIGNAL TO PROVID	E PEDESTRIAN ACCOM	IMODATIONS AND CROSSW	ALKS.			
					SW E		GLENWOOD AVENUE) WALKS.	AT SR 1820 (LEAD MINE	ROAD)/SR 1670 (BLUE R	DGE ROAD). UPGRADE	TRAFFIC SIGNAL TO P	ROVIDE PEDESTRIAN ACCO	MMODATIONS AND			
					DIV F	VARIO	S SECONDARY ROUT	ES INSTALL LONG LIFE	PAVEMENT MARKINGS.							
					DIV G	SR 134	(DILLARD DRIVE) AT	DILLARD DRVIE MIDDLE	SCHOOL / ORABELLE C	OURT. INSTALL TRAFFI	IC SIGNAL WITH PEDES	TRIAN ACCOMMODATIONS.				
					DIV H	SR 204	(FORESTVILLE ROAD) AT CASHEW DRIVE. IN	STALL TRAFFIC SIGNAL	WITH PEDESTRIAN AC	COMMODATIONS.					
					DIV I	SR 111	(BARBEE CHAPEL RO	DAD) AT DOWNING CREE	K PARKWAY/HALES WO	OD ROAD. INSTALL TR	AFFIC SIGNAL WITH PE	DESTRIAN ACCOMMODATIO	ONS.			
					DIV J	US 70-4	01 (SOUTH SAUNDERS	6 STREET) AT I-440 / I-40	INTERCHANGE. UPGRA	E RAMP TRAFFIC SIGN	NALS.					
					DIV N	SR 164	(E. INDUSTRY DRIVE)	INTERSECTION. INSTAL	L/UPGRADE PEDESTRIA	N ACCOMMODATIONS.						
					0	SR 276	(MAUDE STEWART R	OAD) INTERSECTION. IN	STALL ROUNDABOUT.							
					DIV Q	HERITA	GE HEIGHTS LANE IN	TERSECTION. CROSSWA	LK AND SIDEWALK IMP	ROVEMENTS.						
					DIV R	BRIER	CLUB LANE/SALEM GL	EN LANE INTERSECTION	N. UPGRADE TRAFFIC SI	GNAL AND PEDESTRIA	N ACCOMMODATIONS.					
					DIV S	GARNE	r road to haywood	D STREET. UPGRADE TR	AFFIC SIGNALS AND PE	DESTRIAN ACCOMMOD	ATIONS.					
					DIV T	SR 367	(BLOUNT ST) TO SOU	ITH EAST STREET. UPGF	RADE TRAFFIC SIGNALS	AND PEDESTRIAN ACC	COMMODATIONS.					
					DIV U	SR 308	(CHAPEL HILL ROAD)) INTERSECTION. UPGRA	DE TRAFFIC SIGNAL AN	D INSTALL PEDESTRIA	N SIGNAL AND OTHER	PEDESTRIAN ACCOMMODA	TIONS.			
					DIV V	GREGO	STREET TO ROCK QU	JARRY ROAD. INSTALL/U	PGRADE TRAFFIC SIGN	ALS AND PEDESTRIAN	ACCOMMODATIONS.					
					DIV W	RALEIO LIGHTI		OLE ROAD. UPGRADE T	RAFFIC SIGNALS, INSTA	LL/UPGRADE PEDESTR	RIAN ACCOMMODATION	IS, AND INSTALL				
					REG X	HILBUF	N DRIVE/GLENWWOO	D FOREST DRIVE INTERS	SECTION. INSTALL/UPG	ADE CROSSWALKS, PE	EDESTRIAN SIGNALS, A	ND SIDEWALK.				
					DIV Y	RUSH	TREET INTERSECTION	N. UPGRADE TRAFFIC SI	GNALS AND INSTALL/UP	GRADE PEDESTRIAN A	CCOMMODATIONS.					
					REG Z	СНАРА	NOKE ROAD INTERSE	CTION. UPGRADE TRAFF	IC SIGNAL AND PEDEST	RIAN ACCOMMODATIO	NS.					
					DIV W	SR 436	(MARTIN LUTHER KIN	IG JR BOULEVARD), RAL	EIGH BOULEVARD TO F	OOLE ROAD. UPGRADE	E TRAFFIC SIGNALS, INS	STALL/UPGRADE PEDESTRI	AN ACCOMMODATIONS	, AND INSTALL		
ITEM N AGENDA DATI	E: 1/8/2025					LIGHTI	IG.									CAMPO Lead: Not Assigned

TYPE OF WORK / ESTIMATED COST IN ACTUAL AMOUNT / PROJECT BREAKS

				7074	-											DILANO				_					
ROUTE/CITY	ID		LENGTH	TOTAL PROJ	PRIOR YEARS						L	DELIVERABLE	E PROG								DE	VELOPMENTA	IL PRO		
COUNTY	NUMBER	LOCATION / DESCRIPTION	(Miles)	COST	COST	FUNDS	F	Y 2024		FY 2025		FY 2026		FY 2027		FY 2028			FY 2029			FY 2030		FY 2	.031
HIGHWAY SAFE VARIOUS	ETY PROJECTS HS-2405	SAFETY IMPROVEMENTS AT VARIOUS		10,396,000		HSIP	ТТ		R	2,000 A	3	<u>г</u>		1		1	-	тт				<u> </u>	<u> </u>	1	
DURHAM	110-2403	LOCATIONS IN DIVISION 5.		10,000,000		HSIP			R																
FRANKLIN						HSIP			C																
GRANVILLE						hsip Hsip	R	8,000		1,705,000 A0	G						_	++		_		+ +	\rightarrow		
PERSON						HSIP	R	2,000								-	+	++		-		1	+		
VANCE						HSIP	R	2,000		1												1 1			
WAKE						HSIP			R																
WARREN						hsip Hsip	++		R	, ,							_	++		_		+ +	\rightarrow		
						HSIP											_	++		_		+ +	-+		
						HSIP			R																
						HSIP			C																
						hsip Hsip	++		R	,							_	++		_		+ +	\rightarrow		
						HSIP										-	+	++		-		1	+		
						HSIP			Ū																
						HSIP			U	3,000 A0	0												\square		
						hsip Hsip	U	30,000							\vdash		_	++		_		+	\rightarrow		
						HSIP	U	20,000 2,000									_			_			+		
						HSIP	+ Ť	2,000	ίυ	50,000 O													-		
						HSIP			U	_,															
						hsip Hsip	++		U						\vdash		_	++		_		+	\rightarrow		
						HSIP			U U							+		++		_		+ +	+		
						HSIP			Ĭ														-		
						HSIP					U	10,000	W												
						HSIP	++		U		_						_	++					\rightarrow		
						hsip Hsip				,								++		_		+ +	-+		
						HSIP			l t č											_		1 1	+		
						HSIP			C	297,000 G															
						HSIP	\square		C C	,								++					\rightarrow	4	
						hsip Hsip	++			,					\vdash		_	++		_		+ +	+		
						HSIP			l tõ							+		++		_			+	+	
						HSIP			Ċ																
						HSIP			C	440,000 S															
						hsip Hsip				405,000 V	c	385,000	T				_	++		_		+	\rightarrow		
						HSIP			<u> </u>	405,000 V	c	470,000	w			-	+	++		-		1	+		
						HSIP			c	227,000 X	Ť		<u> </u>												
						HSIP			C																
						hsip Hsip	c	0	A C	,							_	++		_		+ +	\rightarrow		
						HSIP	c	2,000								+		++		_			+	+	
						HSIP	С	14,000	C C																
						HSIP	PE	3,000															\top		
						hsip Hsip	PE	3,000	L C	125,000 D			\vdash		\vdash		+	++		-	\vdash	+	+		
						HSIP	+	3,000	E C	175,000 E						1	+	++		-		+ +	+		
						HSIP	С	18,000	F C	1,832,000 F															
						HSIP			C												Ľ				
				1,921,000		(HSIP)			R	2,000 AE													\bot		
						(HSIP)	++		R	2,000 A0		├	\vdash		\vdash		—	++			\vdash	+	+		
						(HSIP) (HSIP)	++			8,000 G 2,000 H					\vdash		+	++		-	\vdash	+ +	+		<u> </u>
						(HSIP)			R	8,000 R															
						(HSIP)			U	2,000 A/															
						(HSIP) (HSIP)	++			3,000 AE 3,000 A0			\vdash		\vdash			++		-	\vdash	+	+		<u> </u>
						(HSIP) (HSIP)	++			3,000 AC	_				\vdash	-	+	++		-	\vdash		+		-+
						(HSIP)			Ū	30,000 G															
						(HSIP)			U	20,000 H													\mp		
						(HSIP)	++			3,000 R					\vdash		+	++					+		\rightarrow
						(HSIP) (HSIP)	++			2,000 X	- C	270,000	AA		\vdash		+	++		-	\vdash	+	+		<u> </u>
						(HSIP)	++				č	114,000	AB		\vdash	1		++		-			+		-+
DIV - Division HF - State Do SW - Statewic	ollars (Non ST	EX - Exempt Category I) REG - Regional Category TRN - Transition Project	SD - State Do	llars (Non STI)						Pag	je 6 o											LIMINARY AN DRMATION BE			
		•																							

Thursday, March 27, 2025

00	GRAM							[UNFUNDED	1
	FY 2031			FY 2032			FY 2033	-	Fl	JTURE YEAR	٦S
			_			-					┢
_			_								—
			-			-					
_		_	_		_	_					\vdash
_			_								—
_											
											<u> </u>
											<u> </u>
											┣
_											
_			-			-					┢
_											\vdash
_			-			-					┢
_											<u> </u>
											\vdash
											<u> </u>
											\vdash
											⊢
											F
									\square		\vdash
			\vdash								\vdash
											⊢
											E
_			-								⊢
											\vdash
											E

TYPE OF WORK / ESTIMATED COST IN ACTUAL AMOUNT / PROJECT BREAKS

																						_										 		
Ϋ́	ID			LENGTH		DTAL ROJ	PRIO YEAF							DELIVER/	ABLE PRO	GRAM							DEVELOPM	ENTAL	PROG	RAM						UN	NFUND	ED
	NUMBER	LOCATION / DES	RIPTION			OST	COS		6 I	FY 2024		FY 2025		FY 202	26	FY 2027		FY 202	8	F١	Y 2029	_	FY 203	0		FY 2031		FY 203	2	F١	2033	 FUTL	URE YE	EAR
SAFETY	PROJECTS							(HSIP)						C 135	.000 AC		П								ТТ					ТТ				-
								(HSIP)					(C 145	,																			
								(HSIP)	++					297	,		\vdash		+			_			+		+ $+$							_
								(HSIP)	++					243 2 125	1		+ +			_		_			+		+ $+$	-	_	++				_
								(HSIP)						2 125	1							_			+									
								(HSIP)						C 183	,																			
								(HSIP)					(89	,000 Z																			
AA	Amendment Descri	ption: See project br	ak descripti	ions				REG A		US	158 BUSI	NESS (WILLI)	AMSBORO	STREET)	AT US 158 (O	XFORD LOOP	ROAD) AN	ID SR 1646 (S	SE INDUST	ry Driv	VE). UPGRA	DE TR	AFFIC SIGNAL											
	Agenda Comment:	TO ALLOW A	DITIONAL 1	TIME FOR PLANN	NING AND D	DESIGN, DELAY		REG A		SR	1370/SR 2	2684 (TRYON	ROAD) IN	TERSECTIO	ON. UPGRAD	E TRAFFIC SIG	NAL, INST	ALL/UPGRA	DE PEDES	STRIAN A	ACCOMMOD	ATION	IS.											
		CONSTRUCTI	N FROM F	Y 25 TO FY 26.				DIV A								GIGNAL, INSTA																		
	Initiated By:	NCDOT						DIV AC								AL, INSTALL/UI	GRADE F	PEDESTRIAN		IODATIO	ONS.													
	-			_				SW A				APPELL LAN																						
AB	Amendment Descri	ption: See project br	ak descripti	tions				REG AG								L RUMBLE ST																		
	Agenda Comment:			TIME FOR PLANN	NING AND D	DESIGN, DELAY		REG B			•					TO ORANGE C																		
		CONSTRUCT	N FROM F	Y 25 TO FY 26.				REG C				I AND GRAN\ ENT MARKIN		JN I Y. NC 9	6 IN WAKE A	ND GRANVILLE	COUNTY	. SR 1006 IN	WAKE CO	UNTY A	ND NC 50 IN	WAK	AND GRANV	LLE COL	UNTY. I	NSTALL L	NG							
	Initiated By:	NCDOT						DIV D						9 (FDWARI		D). UPGRADE		SIGNAL TO P		PEDESTR	RIAN ACCOL	лмор	ATIONS AND (ROSSW										
	-			_				SW E			-	-		-		D)/SR 1670 (BL										ATIONS AN	D							
AC	Amendment Descri	ption: See project br	ak descripti	tions				•			OSSWAL																-							
	Agenda Comment:			TIME FOR PLANN	NING AND E	DESIGN, DELAY		DIV F		VA	RIOUS SE	CONDARY R	OUTES IN	STALL LON	NG LIFE PAVE	MENT MARKIN	IGS.																	
		CONSTRUCTI	N FROM F	Y 25 TO FY 26.				DIV G		SR	1349 (DIL	LARD DRIVE) AT DILLA	RD DRVIE	MIDDLE SCH	OOL / ORABEL	LE COUR	T. INSTALL	TRAFFIC S	SIGNAL V	WITH PEDES	TRIA	ACCOMMOD	ATIONS.										
	Initiated By:	NCDOT						DIV H		SR	2049 (FOF	RESTVILLE R	ROAD) AT (CASHEW D	RIVE. INSTAI	L TRAFFIC SIG	NAL WIT	H PEDESTRI	AN ACCOM	MMODA	TIONS.													
	-							DIV I		SR	1110 (BAF	RBEE CHAPE	L ROAD)	AT DOWNIN	NG CREEK P	ARKWAY/HALE	S WOOD	ROAD. INST	ALL TRAFF	FIC SIGN	NAL WITH PE	DEST	RIAN ACCOMI	IODATIO	ONS.									
AK	Amendment Descri	ption: See project br	ak descripti	tions				DIV J		US	70-401 (S	OUTH SAUNI	DERS STR	EET) AT I-4	140 / I-40 INTE	RCHANGE. UP	GRADE R	AMP TRAFF	IC SIGNAL	.S.														
	Agenda Comment:	ADD PROJEC	BREAK.					DIV N		SR	1646 (E. II	NDUSTRY DF	RIVE) INTE	RSECTION	. INSTALL/UF	GRADE PEDES	TRIAN AG	CCOMMODA	TIONS.															
		NODOT						0			•					L ROUNDABO																		
	Initiated By:	NCDOT						DIV Q								ND SIDEWALK																		
		See project br	ak descripti	tions				DIV R								GRADE TRAFF					IODATIONS.													
G	Amendment Descri	ption: TO ALLOW AI		TIME FOR PLANN	NING AND I	DESIGN. DELAY	,	DIV S								C SIGNALS AN																		
	Agenda Comment:	CONSTRUCT	N FROM F	Y 25 TO FY 26.				DIV T			•					TRAFFIC SIG																		
		NODOT						DIV U			•		,			RAFFIC SIGNA						PEDE	STRIAN ACCO	MMODA	HONS.									
	Initiated By:	NCDOT						DIV V								ADE TRAFFIC																		
		See project br	ak descripti	tions				DIV W			GLEIGH BO Shting.	ULEVARD I	D POOLE I	ROAD. UPG	RADE TRAF	FIC SIGNALS, I	NSTALL/U	PGRADE PE	DESTRIAN	N ACCOI	MMODATION	15, AN	DINSTALL											
н	Amendment Descri	TO ALLOW		L TIME FOR PL		AND DESIGN.	DELAY	REG X				IVF/GLENWV		REST DRIVE	E INTERSECT	ION. INSTALL	JPGRADE	CROSSWA	LKS. PEDE	STRIAN	SIGNALS.		DEWALK.											
	Agenda Comment:			Y 24 TO FY 25 AM				DIV Y								LS AND INSTAL			- /		,													
		TO FY 26.						REG Z								IGNAL AND PE																		
	Initiated By:	NCDOT						REG A								84 (TRYON RO					C SIGNAL, IN	ISTAL	L/UPGRADE P	EDESTRI	IAN AC	COMMODA	TIONS.							
_								DIV A								TERSECTION.											- 1							
R	Amendment Descri	ption: See project br	ak descripti	tions				DIV A	с							SECTION. UPGI																		
	Agenda Comment:			TIME FOR PLANN	NING AND E	DESIGN, DELAY		DIV A	к	SR	1004 (GAI	RNER ROAD)	, SR 2684	(TRYON RO	OAD) INTERS	ECTION. UPGF	ADE TRA	FFIC SIGNA	L, AND INS	STALL P	EDESTRIAN	SIGN	ALS, CURB RA	MPS, AN	ID CRO	SSWALKS.								
		CONSTRUCTI	N FROM F	Y 25 TO FY 26.				DIV G		SR	1349 (DIL	LARD DRIVE), SR 1349	(DILLARD	DRIVE) AT DI	LLARD DRIVE	MIDDLE S	CHOOL / OR	ABELLE C	OURT. I	INSTALL TR	AFFIC	SIGNAL WITH	PEDEST	RIAN A	ссоммор	ATIONS.							
	Initiated By:	NCDOT						DIV H		SR	2049 (FOF	RESTVILLE R	OAD), SR	2049 (FOR	ESTVILLE RO	AD) AT CASHE	W DRIVE	INSTALL TR	RAFFIC SIG	GNAL WI	ITH PEDEST	RIAN	ACCOMMODA	IONS.										
v			ale daareete t	Kono				DIV R		SR	3067 (TW	ALEXANDER	R DRIVE), E	BRIER CLU	B LANE/SALI	EM GLEN LANE	INTERSE	CTION. UPG	RADE TRA	AFFIC SI	IGNAL AND	PEDES	TRIAN ACCO	IMODAT	IONS.									
X	Amendment Descri	ption: See project br	ak descripti	IONS				REG X								OOD FOREST D									S, AND	SIDEWALK								
	Agenda Comment:			TIME FOR PLANN Y 25 TO FY 26.	NING AND E	DESIGN, DELAY		DIV Y								I. UPGRADE TR																		
	Initiated By:	NCDOT		1 23 10 11 20.				REG Z		05	70/401/NC	50 (WILMING	GIONSIR	(EET), CHA	PANOKE RO	AD INTERSECT	ION. UPG	RADE I RAFI	FIC SIGNAI	IL AND P	PEDESTRIAN	ACCI	JMMODATION) .										
v			ala da sudo d	lana.																														
Y	Amendment Descri	ption: See project br	ak descripti	tions																														
	Agenda Comment:			TIME FOR PLANN Y 25 TO FY 26.	NING AND E	DESIGN, DELAY																												

TYPE OF WORK / ESTIMATED COST IN ACTUAL AMOUNT / PROJECT BREAKS

ROUTE/CITY	ID		LENGTH	TOTAL	PRIOR			DELIVERABLE PI	ROGRAM			DEVELOPMENTAL P	PROGRAM			UNFUNDED
COUNTY	NUMBER	LOCATION / DESCRIPTION		PROJ COST	YEARS FUNDS	FY 2024	FY 2025	FY 2026	FY 2027	FY 2028	FY 2029	FY 2030	FY 2031	FY 2032	FY 2033	FUTURE YEARS
HIGHWAY SAFE	TY PROJECTS															
Z	Amendment Descr	iption: See project break descript	ions													
	Agenda Comment:	TO ALLOW ADDITIONAL CONSTRUCTION FROM F		NG AND DESIGN, DELAY												
	Initiated By:	NCDOT														
ITEM N AGENDA DA	TE: 3/6/2025															CAMPO Lead: Not Assigned

TYPE OF WORK / ESTIMATED COST IN ACTUAL AMOUNT / PROJECT BREAKS

ROUTE/CITY			TOTAL	PRIOR			PE OF WORK / ES		ELIVERABLE PF					DEVELOPMENT	AL PROGI
COUNTY	ID NUMBER	LOCATION / DESCRIPTION	LENGTH PROJ I (Miles) COST	YEARS COST	FUNDS	FY 2024	FY 2025		FY 2026	FY 2027		FY 2028	FY 2029	FY 2030	
COUNTY HIGHWAY SAFET VARIOUS DURHAM FRANKLIN GRANVILLE PERSON VANCE WAKE WARREN		LOCATION / DESCRIPTION SAFETY IMPROVEMENTS AT VARIOL LOCATIONS IN DIVISION 5.		_ COST	HSIP HSIP HSIP HSIP HSIP HSIP HSIP HSIP	R 8,000 (R 2,000 R 2,000 R 2,000	R 2,00 R 2,00 C 77,00 C 1,705,00 B 1 R 50,00 R 2,00 R 2,00 R 50,00 R 50,00 R 50,00 R 5,00	00 AB					FY 2029		
					HSIP HSIP HSIP HSIP HSIP HSIP HSIP HSIP		U 3,00 U 50,00 U 2,00 U 3,00 U 3,00 U 5,00 U 5,00 U 5,00 U 5,00 C 270,00 C 114,00 C 135,00 C 243,00 C 243,00 C 120,00 C 120,00 C 130,00 C 1	0 Q 00 R 00 S 00 T 00 V 00 V 00 V 00 V 00 A 00 AA 00 AA 00 AC 00 G 00 H 00 I 00 I 00 Q	10,000 W	Image: Constraint of the sector of					
			141,000		HSIP HSIP HSIP P HSIP HSIP P HSIP		B C 221,00 C 1,301,00 C 125,00 C 125,00 C 175,00	0 S C 0 V C 0 X 0 0 Y 0 0 Z 0 0 A 0 B 0 0 B 0 0 C 0 0 X 0 X	385,000 T 470,000 W	Image: Constraint of the sector of					
D	Amendment I Agenda Com		TIME FOR PLANNING AND DESIGN, DELA	Y	REG A REG AA DIV AB	SR		N ROAD) INTE ERSECTION.	ERSECTION. UPGR . UPGRADE TRAFF	ADE TRAFFIC SIG IC SIGNAL, INSTAI	NAL, INSTALL L/UPGRADE	/UPGRADE PEDE PEDESTRIAN AC			

NEWTON ROAD INTERSECTION. UPGRADE TRAFFIC SIGNAL, INSTALL/UPGRADE PEDESTRIAN ACCOMMODATIONS.

NC 96 TO CHAPPELL LANE. INSTALL RUMBLE STRIPS.

NC 97 IN WAKE COUNTY TO VIRGINIA STATE LINE. INSTALL RUMBLE STRIPS.

NC 157 (GUESS ROAD) FROM DURHAM MUNICIPAL LIMITS TO ORANGE COUNTY LINE. INSTALL LONG LIFE PAVEMENT MARKINGS.

IN FRANKLIN AND GRANVILLE COUNTY. NC 96 IN WAKE AND GRANVILLE COUNTY. SR 1006 IN WAKE COUNTY AND NC 50 IN WAKE AND GRANVILLE COUNTY. INSTALL LONG LIFE PAVEMENT MARKINGS.

Page 9 of 14

COST AND SCHEDULES ARE PRELIMINARY AND SUBJECT TO SIGNIFICANT CHANGE AS MORE INFORMATION BECOMES AVAILABLE

D	Amendment Description:	See project break descip	tions	REG	Α
	Agenda Comment:	TO ALLOW ADDITIONAL	TIME FOR PLANNING AND DESIGN, DELAY	REG	AA
		CONSTRUCTION FROM	FY 25 TO FY 26.	DIV	AB
	Initiated Du	NCDOT		DIV	AC
	Initiated By:	NCDOT		SW	AF
				REG	AG
				REG	В
				REG	С
				-	
DIV - Division C	ategory EX - I	Exempt Category	SD - State Dollars (Non STI)		

TRN - Transition Project

SW - Statewide Category

HF - State Dollars (Non STI) REG - Regional Category

GRAM								UNFUNDED)
FY 2031			FY 2032		FY 2033	-	Fl	JTURE YEA	RS
						 -			
	\vdash								┣──
	+	_		 _					┼──
									-
	\vdash								┣──
	+			 					┼──
									<u> </u>
	ļļ								\vdash
	\vdash	_							⊢
	┝─┼	_							┢──
	╞┼	_						ļ	┢
	\vdash								—
	+			 					┼──
									\vdash
	\square								⊢
	\vdash								⊢
	\vdash			 					┣──
									<u> </u>
	┢┼┤								⊢
	\vdash								⊢
	\vdash	_							┢
	┝─┼	_							⊢
	┝┼								\vdash
									\vdash
	\vdash								┣—
	┝─┼								┢──
	┝─┼	_							┢──
	┝┼	_							⊢
									⊢

TYDE OF WORK / ESTIMATED COST IN ACTUAL AMOUNT / DPO JECT REAKS

								TYPE OF V	WORK / ESTIMA	TED COST IN ACTU	IAL AMOUNT / PROJ	ECT BREAKS								
ROUTE/CITY	ID			LENGTH	TOTAL	PRIOR				DELIVERABLE	PROGRAM			DEVELO	OPMENTAL PR	OGRAM				UNFUNDED
COUNTY	NUMBER	LOCATIO	ON / DESCRIPTION	(Miles)	PROJ COST	COST FUND	S FY 202	24	FY 2025	FY 2026	FY 2027	FY 2028	FY 2029	F	Y 2030	FY 2031	FY 2032	FY 2033		FUTURE YEARS
COUNTY HIGHWAY SAFET			IN / DESCRIPTION	(Miles)	COST	COST FUND	2) = 	SR 1656 (TRII US 70 (GLEN CROSSWALK VARIOUS SE SR 1349 (DILI SR 2049 (FOF SR 1110 (BAF US 70-401 (SI SR 1646 (E. II SR 2763 (MAI HERITAGE HI BRIER CLUB GARNER ROJ SR 3670 (BLC SR 3081 (CHA GREGG STRE RALEIGH BO LIGHTING. HILBURN DR RUSH STREE CHAPANOKE	INITY ROAD) AT SR IWOOD AVENUE) A KS. CONDARY ROUTE LARD DRIVE) AT D RESTVILLE ROAD) RBEE CHAPEL RO. OUTH SAUNDERS NDUSTRY DRIVE) I UDE STEWART RO IEIGHTS LANE INTI S LANE/SALEM GLE NAD TO HAYWOOD OUNT ST) TO SOUT APEL HILL ROAD) EET TO ROCK QU/ DULEVARD TO POO RIVE/GLENWWOOD ET INTERSECTION. E ROAD INTERSEC	2 3009 (EDWARDS MIL AT SR 1820 (LEAD MIN IS INSTALL LONG LIF DILLARD DRVIE MIDDI AT CASHEW DRIVE. AD) AT DOWNING CR STREET) AT I-440 / I-4 INTERSECTION. INST/ DAD) INTERSECTION. INST/ DAD) INTERSECTION. CROSSY EN LANE INTERSECTI STREET. UPGRADE T TH EAST STREET. UP INTERSECTION. UPGRADE T ARRY ROAD. UPGRADE DE FOREST DRIVE INTE UPGRADE TRAFFIC TION. UPGRADE TRA	L ROAD). UPGRADE TR E ROAD)/SR 1670 (BLUE E PAVEMENT MARKING E SCHOOL / ORABELLE NSTALL TRAFFIC SIGN. EEK PARKWAY/HALES 1 0 INTERCHANGE. UPGF ALL/UPGRADE PEDESTI NSTALL ROUNDABOUT (ALK AND SIDEWALK IN DN. UPGRADE TRAFFIC SIGNAL AND SIGNALS AND INSTALL/UP SIGNALS AND INSTALL/UP SIGNALS AND INSTALL/ FFIC SIGNAL AND PEDE	AFFIC SIGNAL TO PRO RIDGE ROAD). UPGR/ S. COURT. INSTALL TRA AL WITH PEDESTRIAN VOOD ROAD. INSTALL ADE RAMP TRAFFIC S RIAN ACCOMMODATIO SIGNAL AND PEDESTRI PEDESTRIAN ACCOMM S AND PEDESTRIAN A AND INSTALL PEDEST GRADE CROSSWALKS UPGRADE PEDESTRIA STRIAN ACCOMMODA	WIDE PEDESTRIAN ACCO ADE TRAFFIC SIGNAL TO AFFIC SIGNAL WITH PEDE ACCOMMODATIONS. TRAFFIC SIGNAL WITH P BIGNALS. NS. RIAN ACCOMMODATIONS. RIAN SIGNAL AND OTHEF AN ACCOMMODATIONS. STRIAN ACCOMMODATIONS. STRIAN ACCOMMODATIONS. N ACCOMMODATIONS.	MMODATIONS A PROVIDE PEDES STRIAN ACCOM EDESTRIAN ACC	IND CROSSWALF STRIAN ACCOMM MODATIONS. COMMODATIONS	(S. IODATIONS AND		FY 2033		FUTURE YEARS
ITEM N AGENDA DAT	E: 2/6/2025																		CAM	PO Lead: Not Assigned
<u>URBAN PROJECT</u> US 401 WAKE	T <u>S</u> HL-0006 H171609	2751 (HILLTOP R PARK ROAD) INT (LAKE WHEELER IN FUQUAY-VARI REDUCED-CONF	P-NEEDMORE ROAD) / OAD) / SR 2752 (AIR ERSECTION AND SR 1 ROAD) INTERSECTIO NA. CONVERT TO LICT INTERSECTIONS 2 2751 TO INTERSECT 75.	375	33,610,000	NHPB/ NHPB/ NHPB/	A U 509		6,721,000	R 149,000 C 12,394,000	R 149,000 C 8,639,000	C 2,746,000								
EX					31,704,000	(NHPB (NHPB (NHPB	A) A) A)	R U	397,000 509,000	R 149,000 C 3,690,000	R 149,000 C 11,416,000	C 8,693,000	C 6,701,000							
	Amendment I	2752 INTE INTE Ment: TO A	(AIR PARK ROAD) INT RSECTION IN FUQUAY RSECTIONS AND REA LLOW ADDITIONAL TI	ERSECTION AND (-VARINA. CONVE LIGN SR 2751 TO ME FOR RIGHT-O	D) / SR 2751 (HILLTOP ROAD SR 1375 (LAKE WHEELER R RT TO REDUCED-CONFLICT INTERSECT OPPOSITE SR 1 IF-WAY ACQUISITION, DELA	íoad) Y														
	Initiated By:	UTIL		FY 25 AND CONST	TRUCTION FROM FY 25 TO F	Y 26.														

ITEM N AGENDA DATE: 1/8/2025

 DIV - Division Category
 EX
 - Exempt Category
 SD
 - State Dollars (Non STI)

 HF
 - State Dollars (Non STI)
 REG
 - Regional Category
 SW
 - Statewide Category
 TRN - Transition Project

CAMPO Lead: Alex Rickard

TYPE OF WORK / ESTIMATED COST IN ACTUAL AMOUNT / PROJECT BREAKS

ROUTE/CITY	ID		LENGTH	TOTAL	PRIOR							DEL	IVERABLE	PROGR	RAM							DEVE		TAL PR	OGRAM					l	UNFUNDED]
COUNTY	NUMBER	LOCATION / DESCRIPTION		PROJ COST	YEARS COST	FUNDS	F	Y 2024		FY 2025		I	FY 2026		FY 20	27		FY 2028		F	Y 2029	 	FY 2030		FY 203	1	FY	2032	FY 2033	FU'	TURE YEARS	_
URBAN PROJECT						-																 			-					 		_
NC 55	HL-0007	SR 1191 (TECHNOLOGY DRIVE) / SR 61	07 1.0	41,714,000		BA	PE	200,000																								_
WAKE	H171585	(EAST WILLIAMS STREET) IN APEX.				NHPBA	R	2,427,000	R	4,853,000)	R	910,000	R	91	0,000																_
		CONVERT INTERSECTION TO				NHPBA	U	1,450,000	U	1,450,000																						
		INTERCHANGE OR ALTERNATIVE INTERSECTION.				NHPBA			C	6,051,000)	С	11,208,000	C	7,64	3,000	С	2,197,00)0													_
		INTERSECTION.																				 								 		
				36,672,000		(NHPBA)			R	4,853,000)	R	910,000	R	91	0,000																-
EX				;		(NHPBA)	U	1,450,000	U	1,450,000)																					_
LA						(NHPBA)						С	6,051,000	С	11,20	3,000	С	7,643,00	00	С	2,197,000											_
	Amendment I	Description: NC 55, SR 1191 (TECHNOL APEX. CONVERT INTERSE INTERSECTION.																														
	Agenda Com	nent: TO ALLOW ADDITIONAL TI CONSTRUCTION FROM FY		NG AND DESIGN, DELAY																												

Initiated By: NCDOT

ITEM N AGENDA DATE: 3/6/2025

AVIATION PROJEC TRIANGLE NORTH EXECUTIVE AIRPORT	<u>CTS</u> AV-5819	INCLUDE R	CT RUNWAY EXTENSION, TO IELOCATION OF UTILITIES, ID ROADWAYS.	25,800,000	T T				R	3,100,0	00		C	; 8	3,567,000	С	7,567,000	С	6,566,000	
(LHZ)		NAVAID AN	ID ROADWATS.																	
FRANKLIN	A130115			26,570,000	(T)		PE	770,000												Т
DIV					(T)				R	3,100,0	00									
DIV					(T)															С
	Amendment E	Description:	TRIANGLE NORTH EXECUTIVE AIRPORT (LE EXTENSION, TO INCLUDE RELOCATION OF ROADWAYS.																	
	Agenda Comr	ment:	ADD PRELIMINARY ENGINEERING IN FY 25 PREVIOUSLY PROGRAMMED. DELAY CONS TO FY 31.																	
	Initiated By:		NCDOT																	

ITEM N AGENDA DATE: 3/6/2025

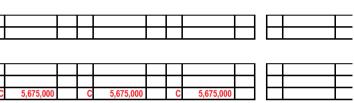
URBAN PROJECT	<u>s</u>																					
SR 1349		E TAVERN ROAD TO SR 1319	0.2	1,397,000	BGDA																	
(DILLARD DRIVE)		S FRANKLIN ROAD) IN RALEIGH.			HF																	
WAKE	INSTAL	L TWO WAY LEFT TURN LANE.			BGDA	R	79,000															
					HF	R	46,000															
					BGDA			C	: 6	692,000												
					HF			C	. 4	406,000												
				974,000	(BGDA)			R	2	221.000							$\overline{\Box}$					
DIV				314,000	(HF)			R	1	130,000												
DIV					(BGDA)				1		С	393,00	0									
					(HF)						C	230,00	0									
	Amendment Description	n: SR 1349 (DILLARD DRIVE), VILL FRANKLIN ROAD) IN RALEIGH.	AGE TAVERN	I ROAD TO SR 1319 (JONES D WAY LEFT TURN LANE.																		
	Agenda Comment:	TO ALLOW ADDITIONAL TIME F CONSTRUCTION FROM FY 25 T		RELOCATION, DELAY																		
	Initiated By:	NCDOT																				

ITEM N AGENDA DATE: 2/6/2025

 DIV - Division Category
 EX
 - Exempt Category
 SD
 - State Dollars (Non STI)

 HF
 - State Dollars (Non STI)
 REG
 - Regional Category
 SW
 - Statewide Category
 TRN - Transition Project

CAMPO Lead: Alex Rickard



CAMPO Lead: Cara Russell

CAMPO Lead: Chandler Hagen

TYPE OF WORK / ESTIMATED COST IN ACTUAL AMOUNT / PROJECT BREAKS

ROUTE/CITY	ID			LENGTH	TOTAL	PRIOR						DELIVERABL	E PROG	GRAM				DEVELOP	PMENTA	L PRO	GRAM					UNFUNDE	D
COUNTY	NUMBER	LOCATION /	DESCRIPTION	(Miles)	PROJ COST	YEARS COST	FUNDS	FY 2024		FY 2025		FY 2026		FY 2027	FY 2028	FY 2029		FY	2030		FY 2031	FY 2032	F	Y 2033	F	UTURE YE	ARS
CONGESTION MIT (JUDD PARKWAY)	IGATION PRO	DJECTS NC 55 (BROAD STREE		IN 0.5	3,052,000	-	CMAQ	1 1			гт	1		1 1		I I	— - — -			-	1 1		.		 	1	
SR 1110 / SR 5056	HL-0042	FUQUAY-VARINA. CO	NSTRUCT	IN 0.5	3,032,000		L	1									-1 E								$\exists \vdash$		+
WAKE		DEDICATED TURN LA LEG OF JUDD PARKV					CMAQ																		$\exists \vdash$		\square
		LEG OF JUDD FARM	AI.				L CMAQ	+ +	++					+		 $\left \right $		_					++		┥┝		+-
							L																				
							CMAQ	C 10,000	C C	,															\neg		
							L BGDA	C 3,000	C C	521,000 900,000							-	-		_					┥┝		+
					1,219,000		(CMAQ)		C	975.000							= 7								╡┝		<u>+</u>
EX					1,213,000		(L(M))	1	C	244,000																	
	Amendment Agenda Com Initiated By:	IN FUQUA OF JUDD	Y-VARINÀ. CONST PARKWAY. ECT LATEST DELIV	RUCT DEDICA	5 (BROAD STREET) INTE ITED TURN LANES ON SF LE, DELAY CONSTRUCTI	R 5056 LEG																					
	· · · · ·																										
ITEM N AGENDA DATE	E: 2/6/2025																							C	CAMPO Le	ead: Chandler	Hagen
PUBLIC TRANSPO						40.044.000	5007					-		<u>т</u> т	 	 г – т	—		<u> </u>		г – т	 				1	
GOTRIANGLE DURHAM	TG-4821B	ROUTINE CAPITAL - E SHELTERS, BENCHES			32,931,000	16,614,000	5307 5339	A 6,753,000									┥┝								\neg		+
ORANGE		EQUIPMENT, SPARE					L																				上
WAKE		FAREBOX, SERVICE V INCLUDES ADA, PM A VEHICLES					L	A 1,688,000						<u> </u>		<u> </u>	L										<u> </u>
					17,864,000	16,614,000	(5307)		Α	1,000,000	В																\Box
РТ							(L)		Α	250,000	В																

PT			(L)		A
	Amendment Description:	GOTRIANGLE, ROUTINE CAPITAL - BUS STOP SHELTERS, BENCHES, SHOP EQUIPMENT, SPARE PARTS, ENGINES, FAREBOX, SERVICE VEHICLES, ETC INCLUDES ADA, PM AND SERVICE VEHICLES			
	Agenda Comment:	ADD PROJECT AT THE REQUEST OF THE MPO.			

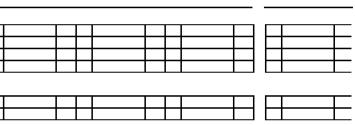
ITEM N AGENDA DATE: 1/8/2025

Initiated By:

NCDOT

DIV - Division Category EX - Exempt Category HF - State Dollars (Non STI) REG - Regional Category Statewide Category TRN - Transition Project EX - Exempt Category SD - State Dollars (Non STI)

Hagen



CAMPO Lead: Crystal Odum

TYPE OF WORK / ESTIMATED COST IN ACTUAL AMOUNT / PROJECT BREAKS

ROUTE/CITY	ID		LENGTH	TOTAL	PRIOR						DELIVERA	BLE PRO	OGRAM							DE	VELOPME	NTAL PR	ROGRAN	Λ					UNFUN	DED
COUNTY	NUMBER	LOCATION / DESCRIPT		PROJ COST	YEARS COST	FUNDS	FY 2024		FY 2025		FY 2026		FY 2	2027		FY 2028		FY 20	29	_	FY 203)	FY	2031	FY 2032	F	Y 2033	<u> </u>	FUTURE Y	/EARS
PASSENGER RAIL PIEDMONT CORRIDOR ALAMANCE CABARRUS DAVIDSON DURHAM GUILFORD	P-2918	TRAIN 74 / 75 OPERATIONS BETW CHARLOTTE AND RALEIGH, EQUI AND CAPITAL YARD MAINTENANG FACILITY.	PMENT	212,794,000 220,951,000	186,176,000 186,176,000	CMAQ S CMAQ S (CMAQ) (HF(M))	O 7,226,000 O 1,806,000	0	7,231,000 1,808,000		0 10,037,0 0 2,509,0	, v	0 10,53 0 2,63																	
MECKLENBURG ORANGE RANDOLPH ROWAN WAKE																														
EX	Amendment De	escription: PIEDMONT CORRIDO AND RALEIGH, EQUIF		PERATIONS BETWEEN CHA																										
	Agenda Comm	ent: ADD OPERATING FUN PROGRAMMED.	DS IN FY 25, FY 26	6, AND FY 27 NOT PREVIOU	SLY																									
	Initiated By:	NCDOT																												
						A C D F G H I	PUI EQ PA: CR PUI CA	RCHASE 2 UIPMENT UIPMENT SSENGER ISP CHAR RCHASE 4 PITAL YAI	REBUILD - 2 If 2 USED LOCO REHABILITAT REHABILITAT 2 TRAIN SECU LOTTE MAINT 4 USED PASSI RD PHASE 1 II TIONS AND P	MOTIVES TION - 3 L TION - 3 P IRITY SYS TENANCE ENGER C MPROVE	S - COMPLET OCOMOTIVE PASSENGER STEM, CCTV I E FACILITY - 1 CARS AND RE MENTS - EXT	E S - IN PRO CARS - CO DATA NET RACK EX HABILITA END TRAC	OGRESS OMPLETE TWORK ANI (TENSION A ATE 7 PASS CKS 1 AND	D GENERA AND SHOP ENGER CA 2, MAJOR	P BUILDIN ARS - IN	IG - IN PRO PROGRESS	GRESS	RESS												
ITEM N AGENDA DATE	: 2/6/2025																											CAMP	PO Lead: Crys	stal Odum
URBAN PROJECTS CLAYTON JOHNSTON		CLAYTON SIGNAL SYSTEM.	6.2	5,088,000	328,000	BG50200 BG50200		U	260,000 2,093,000		C 2,407,0	00																∃Ę		Ŧ
REG				4,288,000	328,000	(BG50200) (BG50200) (BG50200)		C	260,000 31,000	A (C 2,425,0 C 8,0	00 A 00 B		04,000 A 32,000 B														∃⊧	<u>+</u>	

		4,288,000	328,000	(BG50200)		U	260,000											L
REG				(BG50200)		С	31,000 /	A (С	2,425,000 A	C	504,0						Ĺ
				(BG50200)					C	8,000 B	C	732,0	00 B					L
	Amendment Description:	CLAYTON, CLAYTON SIGNAL SYSTEM.																
	Agenda Comment:	REMOVE CONSTRUCTION PREVIOUSLY PROGRAMMED IN FY 25. CONSTRUCTION TO BE FUNDED UNDER U-5943A AND U-5943B.																
	Initiated By:	NCDOT																
	A Amendment Description:	See project break desciptions																
	Agenda Comment:	CREATE PROJECT BREAK AT THE REQUEST OF THE PROJECT MANAGEMENT UNIT.		REG A REG B		· ·				South of North of								
	Initiated By:	NCDOT																
l	B Amendment Description:	See project break desciptions																
	Agenda Comment:	CREATE PROJECT BREAK AT THE REQUEST OF THE PROJECT MANAGEMENT UNIT.																
	Initiated By:	NCDOT																
ITEM N AGENDA D	ATE: 3/6/2025																	

DIV - Division Category EX - Exempt Category HF - State Dollars (Non STI) REG - Regional Category SW - Statewide Category TRN - Transition Project EX - Exempt Category SD - State Dollars (Non STI) CAMPO Lead: Evan Koff

TYPE OF WORK / ESTIMATED COST IN ACTUAL AMOUNT / PROJECT BREAKS

ROUTE/CITY	ID		LENGTH	TOTAL	PRIOR				DELIVERABLE	PROG	GRAM				DEV	ELOPMEN	AL PROGRAM					UNFUNDED
COUNTY	NUMBER	LOCATION / DESCRIPTION		PROJ COST	YEARS COST	FUNDS	FY 2024	FY 2025	FY 2026		FY 2027	FY 20	28	FY 2029		FY 2030	FY 2031	FY 203	2	FY 2033		FUTURE YEARS
URBAN PROJECT US 64 WAKE	<u>S</u> U-5301 H090524-E	WEST OF SR 1308 (LAURA DUNCAN ROAD) TO US 1 IN APEX AND CARY. CORRIDOR UPGRADE AND IMPROVEMENTS.	3.2	240,169,000	1,000,000	T T T					R 19,502,000 U 2,006,000	R 29,253 U 2,006		R 29,253,000	R C	2,438,000 1,346,000			000 C	32,052,000		C 25,250,000
SW				39,004,000	1,000,000	(NHP) (NHP) (NHP)					R 896,000 A U 52,000 A	R 3,584 U 52	,000 A ,000 A	R 560,000 A C 16,150,000 A	R C	560,000 16,150,000	A					
A	Amendment Agenda Com			of the division.		SW A	US 6	I, CSX RAILROAD BRID	DGE OVER US 64. REPL	ACE RA	ILROAD BRIDGE.											
	Initiated By:	NCDOT																				
ITEM N AGENDA DAT	E: 1/8/2025																			C	CAMPO Le	ead: Kenneth Withrow

TYPE OF WORK / ESTIMATED COST IN ACTUAL AMOUNT / PROJECT BREAKS

					•							ECT BREAK	5													
ROUTE/CITY	ID		TOTAL					DELI	/ERABLE P	PROGRAM	1						DEVELOPN	MENTAL	PROGRAI	N					UNFUI	IDED
COUNTY	NUMBER	LOCATION / DESCRIPTION	PROJ COST	FUNDS	FY 2024		FY 2025	F١	Y 2026	F	Y 2027	FY	2028		FY 2029		FY 20	030	F١	(2031		FY 2032	FY 2033		FUTURE	YEARS
VARIOUS	BO-2424	See amendment description below	1,100,000	(CMAQ)		PE	367,000	PE	367,000	PE	366,000															
EX																										
	Amendment Descri	otion: VARIOUS, INTEGRATED MOBILITY DIVIS COORDINATION ACTIVITIES.	SION BICYCLE AND PEDESTRIAN																							
	Agenda Comment:	ADD PROJECT AT THE REQUEST OF TH INITIATIVES.	E OFFICE OF STRATEGIC																							
	Initiated By:	NCDOT																								
ITEM N AGENDA DATE																								CAM	PO Lead: No	of Assigned
	HN-0037	See amendment description below	250,000	CRPANY			250,000				-			<u> </u>		= ;										
	1114-0037	dee amenument description below	230,000	CREANT	1 1		230,000		I	11	1	11				1 1			1 1		1 1					
EX																										
	Amondmont Dopori	ption: See project break desciptions		EX	ST		EVELOP CARE		TION STRATE		MISSIONS T	001														
	Agenda Comment:	ADD PROJECT AT THE REQUEST OF TH	E OFFICE OF STRATEGIC	EX.		ATEMDE, D						002.														
	, igonia commenti	INITIATIVES.																								
	Initiated By:	NCDOT																								
ITEM N AGENDA DATE	: 1/8/2025																							CAM	PO Lead: No	t Assigned
NCSU CLEAN ENERGY TECHNOLOGY CENTER	HN-0038	See amendment description below	5,930,000	(CMAQ) (L(M))			4,744,000 1,186,000																			\pm
EX																										
	Amendment Descri	ption: NCSU CLEAN ENERGY TECHNOLOGY C ADVANCED TECHNOLOGIES (CFAT).	ENTER, CLEAN FUELS AND																							
	Agenda Comment:	ADD PROJECT AT THE REQUEST OF TH INITIATIVES.	IE OFFICE OF STRATEGIC																							
	Initiated By:	NCDOT																								
ITEM N AGENDA DATE	: 2/6/2025																							CAM	PO Lead: No	t Assigned
SR 1908 (FIRE DEPT ROAD) EX	HN-0040	See amendment description below	8,800,000	(CRPLT5) (T(M)) (CRPLT5) (T(M)) (CRPLT5) (T(M))		PE PE	800,000 200,000	C 5	800,000 200,000 5,440,000 1,360,000																	

Amendment Description:	SR 1908 (FIRE DEPT ROAD), BUFFALO ROAD INTERSECTION NORTH OF WILSON'S MILLS. CONSTRUCT ROUNDABOUT.
Agenda Comment:	ADD PROJECT AT THE REQUEST OF THE OFFICE OF STRATEGIC INITIATIVES AND PROGRAM SUPPORT.
Initiated By:	NCDOT
ITEM N AGENDA DATE: 3/6/2025	

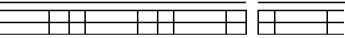
DIV - Division CategoryEX- Exempt CategorySD- State Dollars (Non STI)HF- State Dollars (Non STI)REG- Regional CategorySW- Statewide CategoryTRN- Transition Project

TYPE OF WORK / ESTIMATED COST IN ACTUAL AMOUNT / PROJECT BREAKS

American Description A TREPUBLE SINCE ACTIVE APPRAISE AREA DESCRIPTION APPRAISE AND A DESCRIPTION APPRAISE AND	FY 2033 FUTURE YEARS FY 2033 FUTURE YEARS FUTURE YEARS FUTURE YEARS CAMPO Lead: Not Assign FUTURE YEARS
Image: Second	CAMPO Lead: Not Assign
K Kanada Languagi Kanaga K	CAMPO Lead: Not Assign
Answer Barley Law Same C Distribution of Status Index Reference Reference Reference	CAMPO Lead: Not Assign
Ageds Commer Ageds Commer <td< td=""><td>CAMPO Lead: Not Assign</td></td<>	CAMPO Lead: Not Assign
Revelop: Revelop: Revelop: Note:	CAMPO Lead: Not Assign
ialed fragment istorial image: ima	CAMPO Lead: Not Assign
International State State<	CAMPO Lead: Not Assign
STATEWIDE TA 465 See amendment description below R2,00,000 Strip A 4,200,000 Image: Comparison of the stription of the	
Image: Section of the sectio	
PT Anendment Description: STATEWIDE, SSTICAVITAL PROJECTS FOR RUBAL AREAS Agenda Comment: MODE/Y FUNDS AT THE REQUEST OF THE INTEGRATED MOBILITY DIVISION. Risteri dgr: MODE/Y FUNDS AT THE REQUEST OF THE INTEGRATED MOBILITY DIVISION. MODE/Y TEXT TEXT Statematic dgr: Statematic dgr: RISTERIDE Statematic dgr: Statematic dgr: Statematic dgr: PT Anendment Description: MODE/Y FUNDS AT THE REQUEST OF THE INTEGRATED MOBILITY DIVISION. TEXT Mondment: MODE/Y FUNDS AT THE REQUEST OF THE INTEGRATED MOBILITY DIVISION. PT Anendment Description: STATEMIDE, STATEMIDE, STATEMIDE, STATEMIDE, STATEMIDE MOBILITY DIVISION. PT Mondment: MODE/Y FUNDS AT THE REQUEST OF THE INTEGRATED MOBILITY DIVISION. PT Mondment: MODE/Y FUNDS AT THE REQUEST OF THE INTEGRATED MOBILITY DIVISION.	
Ageda Commer MDDFY FUNDS AT THE REQUEST OF THE INTEGRATED MOBILITY DVISION. Initiate By: 0.007 T	
Ageda Commert MODEY FUNDS AT THE REQUEST OF THE INTEGRATED MOBILITY DIVISION. Initiated By: NOTIFY T Note: Statewide in the secret of the integration below in the secret of the integrated mobility division. T Note: Statewide integration below in the secret of the integrated mobility division. T Note: Statewide integration below in the secret of the integrated mobility division. T Note: Statewide integrated mobility division. T Note: Statewide integrated mobility division.	
Ageda Commeri MODEY FUNDS AT THE REQUEST OF THE INTEGRATED MOBILITY DIVISION. Initiated By: MODEY TO 1000 Seamediment description below 3000 Sistem of the integrated model into a sistem of the integrate	
TEN N AGENDA DET: 18/02 Toom of the interception below Source of	
STATEWIDE To 008 See amendment description below 500.00 Statewide Statewide <td< td=""><td></td></td<>	
Image: state with the service of the state with the service of th	CAMPO Lead: Not Assign
PT Amendment Description STATEWIDE, S339(b) DISCRETIONARY GRANT FOR FACILITY CONSTRUCTION Agenda Comment MODIFY FUNDS AT THE REQUEST OF THE INTEGRATE DOBILITY DIVISION Initiade By: NCDT TETEN A AGENDA DATE: Jointon 1 STATEWIDE NCOT TETEN A MENDMENT EXCENT Segment description below Statewide Segment description below Maintend Description Segment description below Statewide Statewide, S339(b) DISCRETIONARY GRANT FOR FACILITY CONSTRUCTION Remaindend Description Segment description below Statewide Statewide, S339(b) DISCRETIONARY GRANT FOR FACILITY CONSTRUCTION Remaindend Description Segment description below Statewide Statewide, S339(b) DISCRETIONARY GRANT FOR FACILITY CONSTRUCTION Remaindend Description Segment description below Statewide, Sa39(b) DISCRETIONARY GRANT FOR FACILITY CONSTRUCTION Remaindend Description Statewide, Sa39(b) DISCRETIONARY GRANT FOR FACILITY CONSTRUCTION Remaindend Description Statewide, Sa39(b) DISCRETIONARY GRANT FOR FACILITY CONSTRUCTION Remaindend Description Statewide, Sa39(b) DISCRETIONARY GRANT FOR FACILITY CONSTRUCTION	
Anendem Low Anendem Low State With Description And State Reducts to PER Actility Construction Agende Comme MoDify Funds at the Reducts to Fith Live Scate Doublity Duty State Initiate Agende Comme MoDify Funds at the Reducts to Fith Live Scate Doublity Duty State Reducts at the Agende Comme MoDify Funds at the Reducts to Fith Live Scate Doublity Duty State Reducts at the Agende Comme State With Agende	
Aged Comme MOIFY FUNDS AT THE REQUEST OF THE INVESTOR Initiate By: NOT TETM AGENDA DATE: Solution STATEWIDE Solution TATEWIDE Solution PT Amediment Barstorie Statewide State S	
Aged Comment MOIPY FUNDS AT THE REQUEST OF THE INTEGRATED MOBILITY DIVISION. Initiate Days NOT TETEN AGENDA THE Solo (Street Comment of Commentof Comment of Comment of Comment of Comment	
Initiated By: NCDT ITEM N AGENDA DATE: 1/8/2025 Item N ademand description below 5,600,000 Item N ademand description description below Item N ademand description description below 5,600,000 Item N ademand description descriptindescription description descriptindescription descripti	
ITEM N AGENDA DATE: Image: Statewide in the scription below 5,600,000 Image: Statewide in the scription below 1mage: Statewide in the scriptin below 1mage: Statewide in t	
STATEWIDE See amendment description below 5,600,000 C 4,200,000 I	CAMPO Lead: Not Assign
PT Amendment Description: STATEWIDE, 5339(b) DISCRETIONARY GRANT FOR FACILITY CONSTRUCTION Agenda Comment: MODIFY FUNDS AT THE REQUEST OF INTEGRATED MOBILITY DIVISION.	
Amendment Description: STATEWIDE, 5339(b) DISCRETIONARY GRANT FOR FACILITY CONSTRUCTION Agenda Comment: MODIFY FUNDS AT THE REQUEST OF INTEGRATED MOBILITY DIVISION.	
Agenda Comment: MODIFY FUNDS AT THE REQUEST OF INTEGRATED MOBILITY DIVISION.	
Agenda Comment: MODIFY FUNDS AT THE REQUEST OF INTEGRATED MOBILITY DIVISION.	
Initiated By: NCDOT	
ITEM N AGENDA DATE: 1/8/2025	CAMPO Lead: Not Assign
NCDOT TC-0018 See amendment description below 20,000,000 (5310) A 10,000,000 Image: Constraint of the second sec	
(S) A 5,000,000 A 5,000,000,000 A 5,000,000 A 5,000,000,000 A 5,000,000 A 5,000,000 A 5,000,000 A 5,000,000 A 5,00	
PT	
Amendment Description: NCDOT, 5310 CAPITAL PROJECTS FOR RURAL AND URBAN AREAS. Agenda Comment: MODIFY FUNDS AT THE REQUEST OF THE INTEGRATED MOBILITY DIVISION.	
Initiated By: NCDOT	
ITEM N AGENDA DATE: 1/8/2025	CAMPO Lead: Not Assign
	CAME O Leau. NOLASSIGN
DIV - Division Category EX - Exempt Category SD - State Dollars (Non STI) Page 2 of 7 COST AND SCHEDULES ARE PRELIMINARY AND SUBJECT TO	

DIV - Division Category EX - Exempt Category HF - State Dollars (Non STI) REG - Regional Category SW - Statewide Category TRN - Transition Project SD - State Dollars (Non STI) SW - Statewide Category

Thursday, March 27, 2025



TYPE OF WORK / ESTIMATED COST IN ACTUAL AMOUNT / PROJECT BREAKS

ROUTE/CITY	חו		TOTAL				DELIVERABLE P	ROGRAM			DEVELOPMENTA	L PROGRA
COUNTY	NUMBER	LOCATION / DESCRIPTION	PROJ COST	FUNDS	FY 2024	FY 2025	FY 2026	FY 2027	FY 2028	FY 2029	FY 2030	F
NCDOT	TC-0021	See amendment description below	27,000,000	(5339)		A 13,000,000						
				(L)		A 7,000,000						
				(S)		A 7.000.000						

DOUTE/OFTY			TOTAL						ABLE PROG		 			DEVELOPN	IENTAL PR	ROGRAM						UNFUND	ED
ROUTE/CITY COUNTY	ID NUMBER	LOCATION / DESCRIPTION	PROJ COST	FUNDS	FY 2024		FY 2025	FY 202		FY 2027	FY 2028	FY 2029		FY 20		FY 20	31	FY 2032		FY 2033] L ;	FUTURE YE	
NCDOT	TC-0021	See amendment description below	27,000,000	(5339)		A	13,000,000																干
				(L) (S)		A	7,000,000																
РТ																							
	Amendment Descript	ion: NCDOT, 5339 STATEWIDE RURAL MODIFY FUNDS AT THE REQUEST OF T																					
	Agenda Comment:	NCDOT	HE INTEGRATED MOBILITY DIVISION.																				
ITEM N AGENDA DATE	Initiated By:	NCDOT																			CAM	O Lead: Not A	ssianed
NCDOT	TM-0023	See amendment description below	6,000,000	(5310)			6.000.000							-				1		1			
			-,,	(0010)	1		0,000,000	1 1		11					- 1 1				_ 1 _ 1				
PT																							
	Amendment Descript	ion: NCDOT, INTEGRATED MOBILITY DIVISIO TO SUPPORT THE IMD WITH PROVIDING OVERSIGHT AND PROVIDE TECHNICAL OF PROJECTS AND PLANS FOR SMALL ADMIN/OPE	SUBRECIPIENT MONITORING AND ASSISTANCE IN THE DEVELOPMENT																				
	Agenda Comment:	MODIFY FUNDS AT THE REQUEST OF T	HE INTEGRATED MOBILITY DIVISION.																				
	Initiated By:	NCDOT																					
ITEM N AGENDA DATE	E: 1/8/2025																				CAM	O Lead: Not A	ssigned
NCDOT	TM-0027	See amendment description below	42,000,000	(5311) (L) (S)			28,000,000 7,000,000 7,000,000																Ŧ
PT																							
	Amendment Descript	ion: NCDOT, 5311 ADMINISTRATIVE FUNDS I	OR FTA GRANTS																				
	Agenda Comment:	MODIFY FUNDS AT THE REQUEST OF T	HE INTEGRATED MOBILITY DIVISION.																				
	Initiated By:	NCDOT																					
ITEM N AGENDA DATE	E: 1/8/2025																				CAM	O Lead: Not A	ssigned
NCDOT	TM-0028	See amendment description below	15,000,000	(5311)		0	10,000,000	\square											++				\mp
				(⊑)	1		3,000,000	1 1		1 1				I					1 1				
PT																							
	Amendment Descript	ion: NCDOT, 5311 OPERATING FUNDS FOR F	TA GRANTS																				
	Agenda Comment:	MODIFY FUNDS AT THE REQUEST OF T	HE INTEGRATED MOBILITY DIVISION.																				
	Initiated By:	NCDOT																					
ITEM N AGENDA DATE													_ :								CAM	O Lead: Not A	ssigned
NCDOT	TM-0029	See amendment description below	7,000,000	(5311)			7,000,000																
PT																							
	Amendment Descript	ion: NCDOT, 5311 STATE ADMINISTRATIVE F	UNDS FOR FTA GRANTS																				
	Agenda Comment:	MODIFY FUNDS AT THE REQUEST OF T																					
	Initiated By:	NCDOT																					
ITEM N AGENDA DATE	E: 1/8/2025																				CAM	O Lead: Not A	ssigned
DIV - Division C HF - State Dolla SW - Statewide	ars (Non STI) RE	- Exempt Category SD - State G - Regional Category N - Transition Project	e Dollars (Non STI)				Pag	ge 3 of 7								UBJECT TO MES AVAIL							

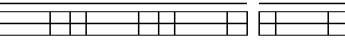
Thursday, March 27, 2025

TYPE OF WORK / ESTIMATED COST IN ACTUAL AMOUNT / PROJECT BREAKS

ROUTE/CITY	ID		TOTAL				DELIVERABLE I	PROGRAM			DEVELOPMENTAL I	PROGRAM			UNFUNDED
COUNTY	NUMBER	LOCATION / DESCRIPTION	PROJ COST	FUNDS	FY 2024	FY 2025	FY 2026	FY 2027	FY 2028	FY 2029	FY 2030	FY 2031	FY 2032	FY 2033	FUTURE YEARS
NCDOT	TM-0031	See amendment description below	2,100,000	(RTAP) (S)		1,400,000 700,000									

РТ

		: NCDOT, RTAP STATEWIDE FUNDS FOR FTA									
	Agenda Comment:	MODIFY FUNDS AT THE REQUEST OF THE IN	TEGRATED MOBILITY DIVISION.								
	Initiated By:	NCDOT									
ITEM N AGENDA DAT	E: 1/8/2025									CAMPO L	ead: Not Assigned
NCDOT	TM-0032 Se	e amendment description below	70,000,000	(5311) (L) (S)	O 30,000,000 O 30,000,000 O 10,000,000						
РТ											
	Amendment Description:	: NCDOT, 5311(F) INTERCITY BUS FUNDS FOR	FTA GRANTS								
	Agenda Comment:	MODIFY FUNDS AT THE REQUEST OF THE IN	TEGRATED MOBILITY DIVISION.								
	Initiated By:	NCDOT									
ITEM N AGENDA DAT	E: 1/8/2025									CAMPO L	ead: Not Assigned
STATEWIDE	TO-0004 Se	e amendment description below	4,500,000	(S) (SSO)	A 800,000 A 2,200,000	A 500 A 1,000					
РТ											
	Amendment Description:	: STATEWIDE, SYSTEM SAFETY OVERSIGHT G DIVISION.	RANT FOR NCDOT RAIL								
	Agenda Comment:	MODIFY FUNDS AT THE REQUEST OF THE IN	TEGRATED MOBILITY DIVISION.								
	Initiated By:	NCDOT									
ITEM N AGENDA DAT	E: 1/8/2025									CAMPO L	ead: Not Assigned
STATEWIDE	TQ-6954 Se	e amendment description below	17,000,000	(5310) (L)	O 10,000,000 O 7,000,000						
PT											
	Amendment Description:	: STATEWIDE, 5310 OPERATING PROJECTS FC	OR RURAL AREAS								
	Agenda Comment:	MODIFY FUNDS AT THE REQUEST OF THE IN	TEGRATED MOBILITY DIVISION.								
	Initiated By:	NCDOT									
ITEM N AGENDA DAT	E: 1/8/2025									CAMPO L	ead: Not Assigned



TYPE OF WORK / ESTIMATED COST IN ACTUAL AMOUNT / PROJECT BREAKS

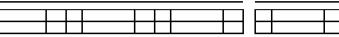
ROUTE/CITY	חו		TOTAL						I	DELIVERABLE	E PRO	GRAM				DEVELOPME	NTAL PI	ROGRA
COUNTY	NUMBER	LOCATION / DESCRIPTION	PROJ COST	FUNDS	FY	Y 2024		FY 2025		FY 2026		FY 2027	F١	Y 2028	FY 2029	FY 2030)	F
NCDOT	TU-0011	See amendment description below	14,000,000	(5303)			PL	8,000,000										
				(L)			PL	3,000,000										
				(S)			PL	3,000,000										

PT

	Amendment Description:	NCDOT, NCDOT-IMD SECTION 5304 PROGRAM FUNDS TO SUPPORT THE INTEGRATED MOBILITY DIVISION URBAN TRANSIT TECHNICAL ASSISTANCE ACTIVITIES.										
	Agenda Comment:	MODIFY FUNDS AT THE REQUEST OF THE INTEGRATED MOBILITY DIVISION.										
	Initiated By:	NCDOT										
ITEM N AGENDA DATE:	1/8/2025											CAMPO Lead: Not Assigned
SR 1700 (COVERED BRIDGE ROAD)	W-5704 See	amendment description below 12,600,000	(HSIP) (T)			- p	72,000 E C 45,000 E C	966,000 E 1,932,000 E				
DIV												
E	Amendment Description:	See project break desciptions	DIV E	SR 1700 (COVERED	BRIDGE ROAD), SAFET	TY IMPROVEMENTS FRO	M 0.1 MILES EAST C	OF SR 1003 (BUFFALO RO	DAD) TO 0.1 MILES WEST	OF SR 2685 (HELENA LAN	IE).	
	Agenda Comment:	TO ALLOW ADDITIONAL TIME FOR UTILITY RELOCATION, DELAY CONSTRUCTION FROM FY 25 TO FY 26.										
	Initiated By:	NCDOT										
ITEM N AGENDA DATE:	1/8/2025											CAMPO Lead: Not Assigned
NC 98	XX-0001 See	amendment description below 2,540,000	(BGDA) (L)			016,000 524,000						
	Amendment Description:	NC 98, (MOORES POND ROAD) CONSTRUCT ROUNDABOUT										
	Agenda Comment:	ADD PROJECT AT THE REQUEST OF THE MPO.										
	Initiated By:	САМРО										
ITEM N AGENDA DATE:	3/26/2025											CAMPO Lead: Not Assigned
(TEN TEN ROAD)	XX-0002 See	amendment description below 380,000	(BGDA) (L) (BGDA) (L)		PE 1 R	168,500 168,500 21,500 21,500						
	Amendment Description:	(TEN TEN ROAD), WIDEN TO 2 EB LANES FROM EAST OF US 401 TO EAST OF (TOPANS)										
	Agenda Comment:	ADD PROJECT AT THE REQUEST OF THE MPO.										
	Initiated By:	САМРО										
ITEM N AGENDA DATE:	3/26/2025											CAMPO Lead: Not Assigned

GRAM				UNFUNDED)
FY 2031	FY 2032	FY 2033	F	UTURE YEA	RS
		_			

F	UTURE YEAR	RS



TYPE OF WORK / ESTIMATED COST IN ACTUAL AMOUNT / PROJECT BREAKS

ROUTE/CITY	ID		TOTAL				D	ELIVERABLE PRO	DGRAM			DI	EVELOPMEN1	AL PRO	GRAM		
COUNTY		LOCATION / DESCRIPTION	PROJ COST	FUNDS	FY 2024	FY 2025		FY 2026	FY 2027	FY 2028	FY 2029		FY 2030		FY 2031	FY 2032	FY 2033
NC 42	XX-0003	See amendment description below	1,251,000	(BGDA)			PE	228,600				ĪΓ					
				(L)			PE	152,400									
				(BGDA)			R	522,000									
				(L)			R	348,000									
	Amendment Descripti	on: NC 42, (PINEY GROVE WILBON) CON FOUR APPROACHES	ISTRUCT LEFT TURN LANES ON ALL														
	Agenda Comment:	ADD PROJECT AT THE REQUEST OF	THE MPO.														

Initiated By:	CAMPO	
ITEM N AGENDA DATE: 3/26/2025		

(BOWLING ROAD)	XX-0004	See amendment description below	1,373,000	(BGDA)		PE	677,600						
				(L)		PE	169,400						
				(BGDA)		R	420,800						1
				(L)		R	105,200						

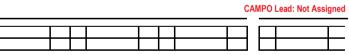
	Amendment Description:	(BOWLING ROAD), (S. MAIN STREET) OPERATION. INSTALL TRAFFIC SIGNAL, CURB & GUTTER, SIDE COMPLIANT RAMPS.							
	Agenda Comment:	ADD PROJECT AT THE REQUEST OF THE MPO.							
	Initiated By:	САМРО							
ITEM N AGENDA DATE	E: 3/26/2025								CAMPO Lead: Not Assigned
(OLIVE CHAPEL ROAD)	XX-0005 See	e amendment description below 1,	,280,000	(BGDA) (L) (BGDA) (L)	PE 501,800 PE 270,200 R 330,200 R 177,800				
	Amendment Description:	(OLIVE CHAPEL ROAD), (APEX BARBECUE) ADD V REALIGN CURVE, COMPLETE SIDEWALK GAP, AN ACCOMMODATIONS AT INTERSECTION.							
	Agenda Comment:	ADD PROJECT AT THE REQUEST OF THE MPO.							
	Initiated By:	САМРО							
ITEM N AGENDA DATE	E: 3/26/2025								CAMPO Lead: Not Assigned
(HOLLY SPRINGS ROAD)	XX-0006 See	e amendment description below 3,	,000,000	(BGDA) (L)	PE 2,400,000 PE 600,000				
	Amendment Description:	(HOLLY SPRINGS ROAD), WIDE TO FOUR-LANE RO 55 (GB ALFORD HIGHWAY) AND (N. MAIN STREET)							
	Agenda Comment:	ADD PROJECT AT THE REQUEST OF THE MPO.							
	Initiated By:	САМРО							
ITEM N AGENDA DATE	E: 3/26/2025								CAMPO Lead: Not Assigned

DIV - Division CategoryEX- Exempt CategorySD- State Dollars (Non STI)HF- State Dollars (Non STI)REG- Regional CategorySW- Statewide CategoryTRN- Transition Project

UNFUNDED] [UNFUNDED
----------	-----	----------

FUTURE YEARS

CAMPO Lead: Not Assigned



TYPE OF WORK / ESTIMATED COST IN ACTUAL AMOUNT / PROJECT BREAKS

ROUTE/CITY	חו		TOTAL				DELIVERABLE PI	ROGRAM			DEVELOPMENT	AL PROGRAM			UNFUNDED
COUNTY	NUMBER	LOCATION / DESCRIPTION	PROJ COST	FUNDS	FY 2024	FY 2025	FY 2026	FY 2027	FY 2028	FY 2029	FY 2030	FY 2031	FY 2032	FY 2033	FUTURE YEARS
CARY	XX-0007	See amendment description below	2,500,000	(L)			C 500,000								
				(TADA)			C 2,000,000								

	Amendment Description:	CONSTRUCT 10-FOOT WIDE STREET-SIDE TRAI CARPENTER ROAD) FROM (HIGH HOUSE ROAD AND THE EAST SIDE OF (GREEN LEVEL CHURC HOPE SCHOOL ROAD) TO (BROOKS PARK LAN) TO (DESIRE MIST LANE) CH ROAD) FROM (GREEN											
	Agenda Comment:	ADD PROJECT AT THE REQUEST OF THE MPO.												
	Initiated By:	САМРО												
ITEM N AGENDA DATE	E: 3/26/2025												CAMPO Le	ead: Not Assigned
ΑΡΕΧ	XX-0008 See	amendment description below	536,500	(L) (TADA)		R	107,300 429,200							
	Amendment Description:	CONSTRUCT SIDEWALK ALONG THE SOUTH SI FROM N MASON STREET TO TUNSTALL AVENU AVENUE FROM CENTER STREET TO E WILLIAM WILLIAMS STREET FROM TUNSTALL AVENUE T NORTH SIDE OF J	IE, ONE SIDE OF TUNSTALL IS STREET, NORTH SIDE OF E											
	Agenda Comment:	ADD PROJECT AT THE REQUEST OF THE MPO.												
	Initiated By:	САМРО												
ITEM N AGENDA DATE	E: 3/26/2025												CAMPO Le	ead: Not Assigned
(BRIDGE STREET)	XX-0009 See	amendment description below	3,558,000	(BGDA) (L) (BGDA) (L)		R R C C	597,600 149,400 2,248,800 562,200							
	Amendment Description:	(BRIDGE STREET), MCLEAN STREET TO N. JUD SIDEWALKS, ADA-COMPLIANT RAMPS, IMPROV SYSTEM, AND ADD PAVEMENT MARKINGS.												
	Agenda Comment:	ADD PROJECT AT THE REQUEST OF THE MPO.												
	Initiated By:	САМРО												
ITEM N AGENDA DATE	E: 3/26/2025												CAMPO Le	ead: Not Assigned

DIV - Division CategoryEX- Exempt CategorySD- State Dollars (Non STI)HF- State Dollars (Non STI)REG- Regional CategorySW- Statewide CategoryTRN- Transition Project